





Status of springs in Namobuddha Municipality

Springs are a lifeline for mountain communities. This map is the result of a collaborative survey by Namobuddha Municipality and ICIMOD, with the help of 22 community resource persons from 11 wards, as part of our effort to create a database of springs for Namobuddha Municipality.



Active sources



Dried sources



Ward



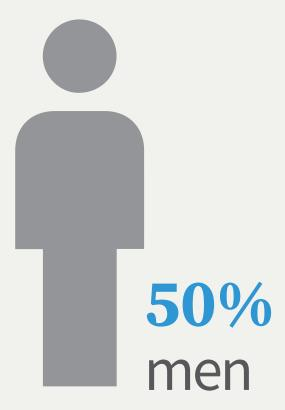
Namobuddha Municipality



**Total** number of wards

**Community resource** persons trained

2 from each ward





Source status



Number of springs 450




Number of ponds

30



Total water

sources 480 mapped



20% dried sources (Number of dried *sources* = *96*)

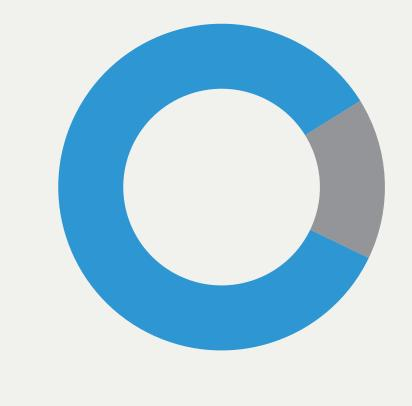


Number of active sources

384

Among the active sources

84% are in use



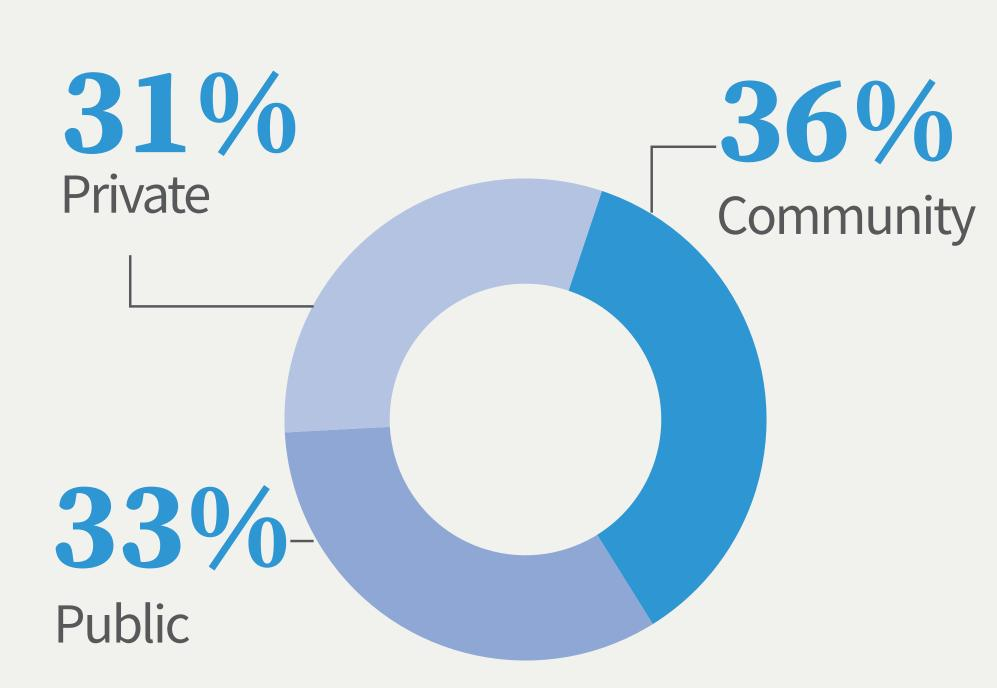
Among the active sources

3706 are tapped for water supply

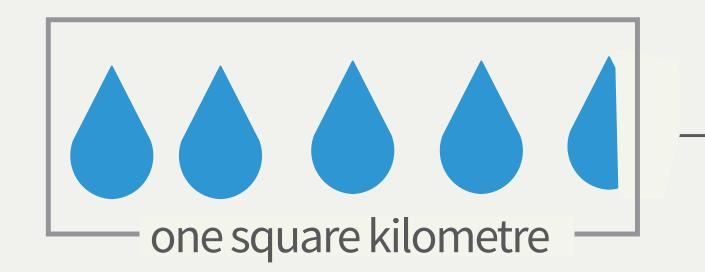
Among the active sources

23% sources have religious/cultural significance (Naag puja, Kul puja, Bandeviko puja, Kriyakarma)

## Source ownership



## Spring density



springs per km<sup>2</sup>

## Source dependence on average



Pond dependence

Household per pond



Spring dependence

