National Workshop on

Options for Flood Risks and Damage Reduction in Bangladesh

7 - 9 September 2004 Bangladesh-China Friendship Centre, Dhaka

Recommendations



Organised By

Prime Minister's Office People's Republic of Bangladesh

31 October 2004

Foreword

Bangladesh is one of the most disaster prone countries in the world. Flood, drought and cyclone occur here quite frequently. Bangladesh experiences normal flood almost every year. However, the incidence of devastating floods has increased in recent times. During last 16 years, the country experienced four devastating floods - in 1987, 1988, 1998 and the last one in 2004.

As a vast flood plain, the country benefits from the normal floods, but the abnormal ones cause enormous damages to infrastructures, agriculture, non-farm activities, transportation, industries, economy and livelihood. Our government is much concerned with the damage caused by such floods, affecting the economy and sustainability of development efforts. It was in the backdrop of the devastating flood of 2004 that the Hon'ble Prime Minister directed us to hold a National Workshop on Floods in order to develop/design a context based set of policy recommendations for flood management in Bangladesh and evaluate the experiences of flooding and flood management initiatives and lessons learnt from different kinds of interventions in the flood plains. The workshop was also asked to explore the socio-economic aspects of the problem.

The workshop was held on 7, 8 and 9 September 2004 in Dhaka with over 900 participants. The workshop concluded with a set of valuable recommendations on options for flood risks and damage reduction in Bangladesh.

The enthusiastic response from the participants showed an earnest desire among all concerned to find a sustainable solution to the problems resulting from floods in Bangladesh.

I take this opportunity to thank all concerned for making this workshop a success. I am sure, the outcome of this workshop will be of some use to the Government of Bangladesh in adopting a pragmatic strategy for flood mitigation in the country.

As the preparation of the proceedings of the National Workshop will take sometime, without waiting for the publication of the final proceedings, we wish to bring the recommendations of the National Workshop to the notice of the policy/ decision makers as early as possible, so that some actions may start soon. An implementation matrix has also been presented here, identifying the implementing Ministry/ Department/ Organization, resource need, probable development partner, the time frame for implementation and the linkages among the recommendations.

Sd/-

Kamal Uddin Siddiqui

Principal Secretary
Prime Minister's Office
& Convenor
National Workshop Organizing Committee

31 October 2004

Contents

Address by Begum Khaleda Zia, the Hon'ble Prime Minister, Government of the People's Republic of Bangladesh
 A Brief Account of the National Workshop on Options for Flood Risks and Damage Reduction in Bangladesh
 Recommendations from the Keynote Papers
 Summary of Recommendations by the Six Working Groups
 Glimpses of the Workshop
 Implementation Matrix

Annex

- ☐ Acronyms and Abbreviations
- ☐ Moderators, Working Group Coordinators and Rapporteurs
- ☐ List of Participants

Address by Begum Khaleda Zia Hon'ble Prime Minister People's Republic of Bangladesh



Bismillahir Rahmanir Rahim

Mr. Chairman,
Colleagues,
Members of the diplomatic corps,
Representatives from donor agencies,
Distinguished water experts and environmentalists,
Participants in the workshop,
Ladies and Gentlemen,

Assalamu Alaikum

Today's workshop is both important and timely. All of you participating in this workshop have achieved excellence in your respective fields by dint of your merit. The nation counts on you. I sincerely hope your deliberations will come upto the nation's expectations from you.

I am sure you are aware of the objectives of this workshop. Since time immemorial, Bangladesh has been known as a flood-prone landmass. Flood is now a reality for our country. The people, land and nature here draw benefits from the normal floods in different ways. However, at times these turn devastating, causing colossal loss of life and property. It is now imperative for us to find ways and means to minimize the risks and damages due to such abnormal floods. If we fail to do so, our progress and achievements will be hindered to a great extent.

I firmly believe the participants of this workshop will be able to come up with appropriate recommendations, drawn from brain storming sessions on various aspects of the flood mitigation experiences elsewhere (Huang Ho and Mississippi, for example) and our own ground realities. I also hope that these recommendations will provide us with immediate, mid-term and long-term strategies to face the devastating floods.

Before, I inaugurate this workshop; I would like to raise some issues for your consideration. The origin of the recurrent floods we face is not Bangladesh. Therefore, we do not have all the solutions within our means. We have fifty-four rivers that have their origin outside Bangladesh. We share rivers with India, China, Nepal and Bhutan. Nothing could be better if all these co-riparian countries could sit together and hammer out a pragmatic plan of action for mutual benefits. In other words, you need to come up with recommendations as to what would be the areas of cooperation and how these could be worked out at bilateral, regional and international levels.

It is also imperative for us to work out a strategy for optimum utilization of the existing techniques and the resources for reducing risks and losses due to floods.

There are some internal reasons that accentuate the severity of floods. These include unplanned construction of roads and dykes, putting in place inadequate drainage systems, filling up rivers and water reservoirs for human settlement and such other acts that destroy the environment. We look forward to your suggestions in overcoming these problems.

Ladies and Gentlemen,

During the last two decades, Bangladesh has faced a number of severe floods. The magnitude of loss due to these floods is on a steep increase. So, is the duration of floods; The reasons include building infrastructure and carrying out activities that lead to destruction of ecology and environment, both in and outside the country. A rise in sea level due to Green House Effect is perhaps another reason for worsening the flood situations. In order to solve these problems, we require concrete suggestions from you.

You have also to find out what should be done with regard to improving the flow and direction of rivers and in deepening their beds; the need for canal digging and building water reservoirs; the requirement for constructing barrages; and the necessity of checking river erosion and salinity within our ability and resources. Furthermore, I urge you to come up with innovative and effective means, as distinct from conventional wisdom, to prevent damages to agriculture, fisheries and livestock, roads and railways, small and large industries, house and educational institutions. I would particularly request you to suggest the use of indigenous technology in this regard. At the same time, you also have to tell us how to make the optimum use of ICT and satellite technology in tackling floods.

We also hope to receive well thoughtout ideas from you with regard to building structures in order better cope with floods and adopting suitable measures for reducing the loss of lives and property during the devastating floods.

I have already directed concerned officials to build new government buildings, including educational institutions, in a way that these can be used as flood shelters. We seek your suggestions about what more can be done in this regard.

We expect necessary recommendations from you on how we may be informed about possible floods much earlier through modernization of flood forecasting and developing an early warning system.

I also request you to come up with precise proposals on improved storage and effective distribution of food, medicine and drinking water during the relief stage and updating the existing government standing orders for facing the floods.

Utmost emphasis should be given on averting loss of lives. Children and women are most vulnerable during the floods. You should, therefore, formulate concrete suggestions as to how they may be provided with extra care and security during the disaster period.

Ladies and Gentlemen,

We have been coping with floods for a long time. However, with the passage of time our methods and techniques have undergone some changes. We may now further fine-tune these by reviewing, analysing and summing up our recent experiences and the various initiatives taken at local and national levels. We have successfully conducted relief activities with our own resources during this year's devastating flood. We have just launched a massive rehabilitation programme. I would like to take this opportunity to thank the friendly countries, international organizations, private bodies and NGOs, which have come forward for successful implementation of this rehabilitation programme.

I understand that local people's representatives, professionals, NGOs, development partners, civil and military officials, media experts, women leaders and members of the law enforcing agencies are taking part in different business sessions of this workshop, along with representatives from relevant Ministries and Departments. I am sure their experiences, particularly those gathered from the field, would make special contributions in formulating the recommendations of this workshop. I also sincerely hope that your recommendations would not only modernize Bangladesh's approach to flood mitigation but also act as a model for other flood-prone countries of the world.

Flood is a national problem. Today's workshop has been organized to adopt a work-plan at the national level to face this problem. Initiatives are required at all levels for implementing the recommendations of this workshop. Therefore, I call upon all our citizens, irrespective of their political affiliation and opinion, to join this great effort to face floods effectively.

I declare the workshop open and wish it all success.

Thank you all.

Allah Hafez Bangladesh Zindabad

A Brief Account of the National Workshop on Options for Flood Risks and Damage Reduction in Bangladesh

In 2004, Bangladesh experienced one of the most devastating floods in nearly 50 years. About 40 % of the country went under water. The damage caused by the flood was to the tune of US\$ 2 billion. Millions people were affected. The most affected were the poor- the most vulnerable in such disasters.

A preliminary assessment of the damage caused by the floods of 2004 shows the following:

Damages caused by the floods of 2004

Affected Districts	39
Affected Upazilas	266
Area Affected	34583 km sq
Affected Families	7,468,128
Affected Population	36,337,944
Human Lives Lost	747
Loss of Livestock	15,143
Crops Destroyed	1,605,958
Crops Damaged (partially)	1,038,176
Houses Destroyed	894,954
Houses damaged (partially)	338,9101
Road Network Destroyed	14,271 km.
Road Network Damaged	45,528 km.
Bridges and Culverts Damaged	5,478
Embankment Damaged	3,158 km.
Schools Destroyed	1,295
Schools Damaged (partially)	24,276

In the backdrop of the devastating flood of 2004, the Hon'ble Prime Minister desired that a National Workshop on Floods be held, in order to develop / design a context based set of policy recommendations for flood management in Bangladesh and evaluate the experiences of flooding and flood management initiatives and lessons learnt from different kinds of interventions in the flood plains. The workshop also explored socio-economic aspects of the problem.

A three day National Workshop on "Options for Flood Risks and Damage Reduction in Bangladesh" was held on 7, 8 and 9 September 2004 in Dhaka at the Bangladesh-China Friendship Centre, Agargaon. The Workshop was organised by the Office of the Prime Minister, Peoples' Republic of Bangladesh. More than 900 participants attended the seminar. The participants included scientists, academicians, engineers, government servants, social workers, NGO leaders, defence personnel, businessmen and industrialists, representatives from development partners and the private sector.

On 7 September 2004, the workshop was inaugurated by the Hon'ble Prime Minister of the People's Republic of Bangladesh. Hon'ble Ministers from the ministries concerned were present throughout the seminar. The Workshop started with presentation of three keynote papers from three very eminent experts on water resources, community participation and economy. Thereafter, the workshop broke up into parallel working group sessions along six broad themes. The themes included: (i) Working Group 1: Flood & Disaster Management and Mitigation Options, (ii) Working Group 2: Impact of Flood on National Transportation and Mitigation Options, (iii) Working Group 3: Impact of Flood on Agriculture, Livestock, Fisheries & Industries Sector and Mitigation Options, (iv) Working Group 4:

Impact of Flood on Housing, Urban Planning Utilities (Water Supply, Sanitations) & Environment and Mitigation Options, (v) Working Group 5: Impact of Flood on Social Services and Law & Order and Mitigation Options, (vi) Working Group 6: Impact of Flood on Economy Major Infrastructures and Livelihood and Mitigation Options.

On 9 September 2004, the workshop concluded successfully and came up with a set of recommendations on the Options for Flood Risks and Damage Reduction in Bangladesh. These were presented, debated and adopted at the plenary session, presided over by Dr. Kamal Uddin Siddiqui, Principal Secretary and Convenor of the National Workshop Organizing Committee.

Organising Committee

Dr. Kamal Uddin Siddiqui - Convenor

Principal Secretary, Prime Minister's Office

Mr. Siddiqur Rahman - Member

Secretary, Ministry of Food and Disaster Management

Dr. Omar Faruque Khan - Member

Secretary-in-Charge, Ministry of Water Resources

Mr. Mukhlesuzzaman - Member

Director General, Bangladesh Water Development Board

Mr. A.N.H. Akhtar Hossain, PEng - Member

Honorary Secretary General, The Institution of Engineers, Bangladesh & Managing Director, Dhaka WASA

Mr. M. Shahidul Hassan - Member

Chief Engineer, Local Government Engineering Department

Mr. A.H.M. Shamsul Islam - Member

Director General, Disaster Management Bureau

Mr. Mahfuzur Rahman - Member

Director General, Department of Relief and Rehabilitation

Mr. Md. Abdul Matin - Member Secretary

APS-II to Hon'ble Prime Minister

Recommendations from the Keynote Papers

Keynote Paper 1: An Overview on Impact of Flood in Bangladesh and Options for Mitigation

By

A. N. H. Akhtar Hossain, PEng Honorary Secretary General, The Institution of Engineers, Bangladesh & Managing Director, Dhaka WASA

General Recommendations

- **Regional cooperation:** As more than 90% of the flood flow originate from outside the country, Bangladesh alone cannot solve the flood problem. For effective flood management, basin-wide approach with concerted regional participation may be pursued. A regional flood management initiative should be initiated with participation from all co-riparian countries.
- The Indian River Link Project: The proposed Indian river link project would be a disaster for the society, economy and ecology of Bangladesh. Immediate actions are required to foster dialogue with the India on this issue. There should also be an initiative from the civil society, academicians, scientists and professionals on both sides of the border to develop awareness regarding the probable adverse effects of the proposed project. Scientific studies may be undertaken to assess all the probable impact of the Indian River Interlink Project. The international community may also be apprised of Bangladesh's points of view.

Flood preparedness

- Flood zoning and risk mapping: A comprehensive approach is required to develop flood zoning and risk maps. All development activities in the floodplains should be coordinated accordingly;
- Rationalization and adequate maintenance of existing FCD projects: for prevention of any failure of flood protection embankments or infrastructure, mitigate adverse impact on unprotected areas, by making existing infrastructure for drainage (sluices, drainage channels etc.) functional;
- **Flood management modeling:** development options in the floodplains should be studied in an integrated and scientific manner;
- Erosion prediction and monitoring: available modeling integrated with remote sensing and GIS technology should be immediately instituted for a nation-wide erosion prediction and monitoring;
- **Drainage Improvement:** The natural drainage need to dredged and made free from encroachment to bring back the original conveyance capacity. Canal Digging program may be strengthened with proper technical guidelines and effective monitoring.
- Off-take Maintenance: It is important the off-takes of the rivers are regularly dredged to allow flood flow distribution in wider areas.
- Integrated Floodplain Management: It is of utmost importance that all agencies operating in the floodplains should follow an integrated approach on a scientific basis. People of floodplains should be consulted and involved in all phases of development. There should be government guidelines for any development in the floodplains, which would pave the way for Integrated Floodplain Management.
- **Urban Flood Management:** Cities and towns are losing the natural drainage routes and flood retention ponds rapidly. As a result, severe drainage congestion in many of the Towns and Cities has become a common phenomenon. There is a need for immediate actions to free the natural drainage routes from encroachment, and to design and implement sustainable drainage management system for each of the urban areas. Proper urban planning should be undertaken for the growth centres and newly developed urban areas, incorporating provisions for urban drainage.
- Improvement of Lead-time for Flood Forecast: The existing flood forecasting technology is able to provide short-term (48 hrs) forecasts, which are not sufficient in taking comprehensive

- flood preparedness/response activities. The lead-time of forecasts could be extended using climate forecasts. The CFAB project has paved the way and the developments made through CFAB should be carried forward.
- Flood Proofing and Shelters: In many areas of Bangladesh, like the Haor areas, Chalan Beel or the depressions of the south-central region, full flood protection would not be advisable because these kinds of measures are not economically viable and at the same time this could result in destruction of the ecologically sensitive wetland environment. Options for flood mitigation in these areas should focus on saving people's life and property. Various flood proofing measures could be adopted for the purpose. One of the options may be to build clustered habitats with all the civic amenities. This may be undertaken on a pilot basis under Asrayan Project for the poor in the Haor areas.

Flood Response

- Updating and further development of the Standing Orders for Disaster Management should be undertaken.
- An ICT based Flood Response system, including a nation-wide network of flood information database by connecting databases of various agencies involved in flood response activities, should be developed and implemented. Such a system could be developed based on internet and wireless communication technologies;
- Training and capacity building of field officials and community workers, volunteers and NGO staffs in flood fighting and relief activities should be undertaken;
- It is imperatives that for implementing a participatory approach in flood disaster management and to make it effective, awareness about any disaster event and the role of all concerned should be clearly understood. For this purposes, the government, NGOs and others concerned should undertake concerted efforts. Together with training and capacity building of field officials and community workers, volunteers and NGO staffs in flood fighting and relief activities, the media has a crucial role to play in all stages of disaster management. The media should play a constructive role by issuing special bulletins about the disaster, and making people aware of their responsibility during and after the floods.

Post Flood Reconstruction and Rehabilitation

- Methods and tools for damage assessment: One of the constraints in responding to any disaster and mobilizing resources for reconstruction and rehabilitation is the lack of reliable data on flood damage. Measures should be taken to develop tools and methods for generating such data;
- Coordination: The limited resources of the government should be properly mobilized and coordinated. For this, all agencies working for the post-flood rehabilitation and reconstruction should carry out their activities in a transparent and coordinated manner. There should be a central flood rehabilitation body to coordinate such activities.

Keynote Paper 2: Flood Disaster Management and Risk Reduction in Bangladesh

By

Muhammad Saidur Rahman Director Bangladesh Disaster Preparedness Centre

Implementation of a proposed project titled as "Reducing Disaster Risks of the Poorest through Sustainable Livelihood Development". This will demonstrate national political commitment to support the poorest households at-risk, living in the most disaster prone areas, to develop capacity to manage livelihoods and thereby address disaster risks.

The objectives of the project are:

Reducing Risks by improving the economic status of the poor who are vulnerable to natural disasters;

- Reducing Poverty by enhancing the long-term development capacity of the poor vulnerable to natural disasters;
- Sustainable Development by enabling access to development resources and services for long-term resilience of the targeted households.

Keynote Paper 3: The Impact of Floods on the Economy of Bangladesh

By

Prof. Wahiduddin Mahmud Department of Economics, Dhaka University & Former Adviser, Caretaker Government

- **Economic Recovery:** To the extent that the increased disbursements meet the genuine short-run needs of working capital and is paid back in time, a moderate expansionary stance in monetary management in the short run may be desirable for the sake of economic recovery, even if it means violating the rigid IMF prescriptions.
- Poverty Alleviation: Ensuring food security is an immediate priority in post-flood economic
 management. Keeping food prices from rising is only one part; another is to know how to
 generate enough purchasing power in the hands of the flood-affected poor so that widespread
 starvation can be avoided.

Summary of Recommendations by the Six Working Groups

Recommendations in the Keynote Addresses and from each of the Working Groups have been were presented under four main stages of flood mitigation. These are (i) Flood Management and Mitigation, (ii) Flood Preparedness, (iii) Flood Response and (iv) Post flood Reconstruction and Rehabilitation.

The recommendations were further grouped into (i) General Recommendations (ii) Structural Measures and (iii) Non-structural Measures.

The implementation period for each of the recommendations was categorized as follows:

i. Immediate: within 6 months
ii. Short-term: within 2 years
iii. Long-term: Between 3 – 10 years

Recommendations of Working Group 1 Flood and Disaster Management and Mitigation Options

Day 1: Tuesday, September 7, 2004

Chair: Mr. Chowdhury Kamal Ibne Yusuf, MP, Hon'ble Minister for Food and

Disaster Management

Co-Chair: Major (Retd.) Hafizuddin Ahmed B.B. MP. Hon'ble Minister for

Water Resources

Day 2: Wednesday, September 8, 2004

Chair: Advocate Goutam Chakraborty, MP, Hon'ble State Minister for Water

Resources

Co-Chair: Mr. Asadul Habib Dulu, MP, Hon'ble Deputy Minister for Food & Disaster

Management

Papers Presented:

1. Flood Forecasting, Warning and Response System by **Mr. Md. Salim Bhuiyan** Executive Engineer, FFWC, BWDB

- Weather Forecasting for Flood Disaster and Mitigation by Mr. Md. Akram Hossain Director, BMD
- 3. Regional Cooperation on Flood Management by **Mr. Tauhidul Anwar Khan**, Member, JRC, Ministry of Water Resources
- 4. BRAC's Experience on Flood Disaster, Risk Management and Reduction **Ms. Nasima Akter, PhD,** Coordinator, Environmental Research Unit, BRAC
- Flood Disaster Management in Dhaka City, Mr. Muhammad Abul Hasnat, Executive Engineer, Dhaka City Corporation
- 6. Flood Disaster Management in the Affected Areas, **Mr. Md. Saeedur Rahman**, Chief Engineer, BWDB
- Application of Remote Sensing and GIS in Flood Mapping, Mr. Abdul Halim Howlader, Mr. A. Z. MD. Zahedul Islam, SPARRSO
- 8. Use of Information and Communication Technology (ICT) in Flood Management by Mr. Emaduddin Ahmad, PEng, Executive Director, Mr. S M Mahbubur Rahman, Division Head, WRP, Mr. Jalaluddin Md. Abdul Hye, PEng, DED (P&D), IWM
- 9. Flood Disaster Management, **Mr. Siddiqur Rahman**, Secretary, Ministry of Food and Disaster Management
- 10. Emergency Food Storage and Supplies, **Mr. Ilahi Dad Khan,** Additional Director, Department of Food
- 11. Impact of Flood on Flood Control and Drainage Infrastructures and Mitigation Measures, **Mr. Giasuddin Ahmed Choudhury**, Additional Director General (Planning), BWDB
- 12. Guidelines on Flood Disaster Management, **Major General A. I. M. Mustafa Reza Noor, NDC**, Armed Forces Division,

Recommendations Flood Management and Mitigation

General Measures

G1-001	Set national priorities on comprehensive flood management
G1-002	Ensure coordinated planning, design and construction of all infrastructure in the floodplains
G1-003	Ensure required fund for maintenance of physical infrastructure (embankments, regulators, barrages, drainage canals, etc.)
G1-004	Ensure risk-based design of projects and ancillary structures
G1-005	Integrate disaster risk management into national development process and introduce Disaster Impact Assessment (DIA) for project approval
G1-006	Adopt a comprehensive all-risks management programme (initiated through the Comprehensive Disaster Management Programme-CDMP)
G1-007	Organise a Regional Conference on Flood Management. This issue may be included in the ensuing SAARC and BIMSTEC agenda.
G1-008	Foster regional cooperation among the co-basin countries such as China, Nepal, India, Bangladesh and Bhutan for collaborative management of water and floods of the Ganges, the Brahmaputra and the Meghna River Basins
G1-009	Create suitable institutional framework like the River Basin organization (RBO) for the Ganges, the Brahmaputra and the Meghna involving the co-basin countries of respective rivers
G1-010	Intensify diplomatic efforts to involve the international community to facilitate regional cooperation for flood management and improvement of flood forecasting and warning system.
G1-011	Urge the co-basin countries to start the process of cooperation by agreeing to establish a mechanism for free flow of all flood related data and information in order to help improve the flood forecasting and warning system in the individual countries
G1-012	Develop policy guidelines for use of advanced analytical tools like mathematical models and GIS for flood impact assessment in any project to be undertaken in the floodplains
Structural	Measures
G1-013	Rationalise existing Flood Control and Drainage (FCD) infrastructures
G1-014	Re-excavate and de-silt rivers, khals and offtakes of distributaries, etc.
G1-015	Ensure safe conveyance of cross-boundary flows by channelising and stabilizing the major rivers.
G1-016	Ensure flood protection to all towns and cities including Dhaka Eastern Embankment with provision for efficient storm water drainage from city areas.
G1-017	Construct cluster residential housing above high flood levels, with all necessary facilities and amenities through dredged filling of 2-3 ha of area in the Haor and flood-prone areas. Remodel and redesign existing Asrayan Projects accordingly. In such a situation, relocate one

village in an area of 2-3 ha. **Non-Structural Measures**

G1-018	Create awareness for community participation in embankment maintenance
G1-019	Promulgate Water Act to regulate all water management activities
G1-020	Prepare an updated topographic map of the country with all infrastructure in digital cover
G1-021	Undertake flood risk zoning/flood mapping preferably through updating the Digital Elevation Model (DEM) based on topographic survey data
G1-022	Develop a distributed flood information base linking the databases of all agencies involved in flood data collection
G1-023	Establish a Flood Response System (FRS) to support flood response activities
G1-024	Extend the existing flood-forecasting model in the upstream basins of major rivers in order to increase the lead-time of forecast.
G1-025	Improve existing weather forecasting (NWP) and climate prediction along with improvement of lead-time of flood forecast in the short-term (5-7 days), medium-term (20-30 days) and long-term (monthly, seasonal) through developing and introducing a Numeric Weather Prediction Model (NWPM). Continue the ongoing programme on Climate Forecast Application in Bangladesh (CFAB).
G1-026	Strictly follow the practices of Flood Management Models and Erosion Forecast Models for flood impact assessment and erosion monitoring
G1-027	Develop guidelines for rehabilitation of infrastructures
G1-028	Develop quick flood damage assessment methods and tools

Flood Preparedness

General Measures

G1-029	Conduct hazard mapping, vulnerability and capacity assessments.
G1-030	Intensify public awareness and advocacy in order to enhance capacity to cope with disasters.
G1-031	Promote family and community level flood preparedness and contingency planning.
G1-032	Include gender issue in planning and implementation of all aspects related to flood risk management
G1-033	Conduct "lessons learnt workshops" on 2004 flood at different levels.
G1-034	Take care of special needs of vulnerable groups, including the disabled, the children and the elderly.
G1-035	Review the Standing Order on Disaster (SOD) to bring about necessary amendments in the light of lessons learnt from the 2004 floods.
G1-036	Ensure wide circulation of and strict adherence to Standing Orders on Disasters (SOD) at all levels. Activate all the committees as stated in the SOD and ensure preparation of Action Plans at all levels.
G1-037	Incorporate the issues and concerns of river erosion and earthquake in the SOD.
G1-038	Develop a Programme Management Information System (PMIS) with updated and accurate information on vulnerable population
G1-039	Strengthen the Disaster Management Bureau in terms of manpower and logistics.
G1-040	Adopt measures to prevent frequent turnover of officials trained and involved in main-stream disaster management.
G1-041	Consider the option of distributing balanced diet as relief goods instead of rice only, specially take care of pregnant women and babies
G1-042	Put in place a mechanism for continuous and routine feedback for improvement of forecast and warning.

Structural Measures

G1-043	Ensure that all structural interventions follow the National Water Policy and National Water Management Plan
G1-044	Construct high raised multi-purpose flood shelters, (including shelters for cattle and other domestic animals) like the cyclone shelters in the coastal areas.
G1-045	Ensure that roads and highways are constructed high enough to be used as a temporary refuge to accommodate flood affected people.
G1-046	Develop at least one flood-proof pond (for drinking water and cooking) in every village.

Non-Structural Measures

G1-047	Promote and strengthen indigenous coping mechanisms and survival techniques among the vulnerable people.
G1-048	Implement the project titled "Reduction of Risk through Sustainable Livelihood Support" for the most vulnerable people.
G1-049	Update flood forecasting data collection system in terms of intensity, frequency, mode of collection and transmission.
G1-050	Establish Flood Preparedness Programme in line with Cyclone Preparedness Programme, as suggested by a UNDP sponsored study report.
G1-051	Commission two Meteorological-cum-hydrological Doppler Radars, one in the northeast (Moulvibazar) and other in northwest (Rangpur) for estimating precipitation covering at least 400km of Ganges, Brahmaputra and Meghna River Basins
G1-052	Improve weather forecasts and warnings by introducing Numerical Weather Prediction (NWP) System together with networking of the existing different observatories in BMD. Transfer the NWP Model of CFAB to BMD with necessary capacity building.
G1-053	Modernize the existing Meteorological Training Institute of BMD with adequate facilities and carry out R&D programmes for upgrading knowledge-base and developing appropriate tools for weather predictions.
G1-054	Put in place an operational flood mapping system based on mathematical modeling, remote sensing and GIS techniques.
G1-055	Ensure that warning messages are made user-friendly and relevant to the local context. Replicate the people- oriented flood warning dissemination procedure piloted by BWDB through BDPC
G1-056	Ensure storage of emergency material (food, fodder, etc.) near flood risk areas and installations
G1-057	Designate BWDB as the nodal agency to issue flood forecasts by coordinating the efforts of BMD, BWDB, IWM and SPARRSO
G1-058	Up-grade the existing GTS Link of BMD from 2400 bps to 64000 bps.
G1-059	Integrate storm water drainage, sewerage system management and flood prevention in urban areas in the flood prone areas of the country specially for Dhaka Metropolitan City areas.
G1-060	Prepare Master Plans for proper land use planning of all urban areas, Municipalities and City Corporations.
G1-061	Ensure availability of equipment, material and manpower prior to the crisis period through effective contingency plans.
G1-062	Put in place a mechanism for continuous training to improve the capacity and skills of all those who are involved in disaster management

Flood Response

General Measures

G1-063 Establish effective communication with the media, so that the extent of damage and government responses are correctly reported.

Structural Measures

- G1-064 Undertake sinking and repair of high platform tube-wells in all the flood-prone areas.
- G1-065 Ensure availability of mobile water treatment plant.

Non-Structural Measures

G1-066 Establish an effective system for Damage and Needs Assessment (DNA)

G1-067 Ensure effective coordination among GoB agencies and between GoB and other agencies

G1-068 Monitor flood response activities at all levels under proper guidelines

Post-Flood Reconstruction and Rehabilitation

Structural Measures

G1-069

G1-070 Ensure safe drinking water and sanitation facilities in flood-prone areas.

Ensure IT and telecommunications support for field level offices.

- G1-071 Undertake re-engineering of damaged structures according to changed hydrological/morphological scenarios.
- G1-072 Undertake skill development programmes for quick assessment of damage and proper rehabilitation measures before the next monsoon.
- G1-073 Put emphasis on creation of employment and income generation for the flood affected people.

Non-Structural Measures

- G1-074 Undertake comprehensive programmes to prevent deaths from starvation, restore homesteads, rehabilitate agriculture, create employment, prevent epidemics, provide nutritional support to pregnant women and children, and bring back life to normalcy.
- G1-075 Ensure safety of vulnerable groups (women, children, disabled) during the floods.
- G1-076 Establish effective GO-NGO coordination for ensuring better flood risk management before, during and after flood disaster.

Recommendations of Working Group 2 Impact of Flood on National Transportation and Mitigation Options

Day 1: Tuesday, September 7, 2004

Chair: Barrister Nazmul Huda, MP. Hon'ble Minister for Communication

Co-Chair: Lt. Col. (Retd.) Akbar Hossain B.B. MP, Hon'ble Minister for Port,

Shipping & IWT

Day 2: Wednesday, September 8, 2004

Chair: Mr. Ziaul Haq Zia, MP, Hon'ble State Minister for Local Govt. Rural

Development & Co-operatives

Co-Chair: Mr. Salahuddin Ahmad, MP, Hon'ble State Minister for Communications

Papers Presented:

 Impact of Flood on Railway & Mitigation Options by Mr. Yusuf Ali Mridha, Bangladesh Railways (BR).

- Impact of Flood on Major Highways & Mitigation Options by Roads and Highways Department by Mr. AKM Faizur Rahman, Additional Chief Engineer (ADB Projects), Roads & Highways Department
- 3. Impact of Flood on Rural Roads and Proposed Mitigation Options, **Mr. Md Shahidul Hassan**, Chief Engineer, Local Government Engineering Department
- 4. Impact of Flood on Waterways & Mitigation Options by **Mr. Napal Chandra Sarker**, Bangladesh Inland Water Transport Authority (BIWTA)
- 5. Impact of Flood on Air Transport & Mitigation Options, **Group Captain M. Obaidur Rahman**, **psc**, Member (Ops & Plan), Civil Aviation Authority
- Impact of Flood on Urban Transportation & Mitigation Options (Major Cities), by Mr.
 Ashraful Alam Sarkar, Senior Transport Economist, Mr. A T M Helaluddin Nagari,
 Advisor, Support Services & Linkages, Dhaka Transport Coordination Board

Recommendations Flood Management and Mitigation

General Measures

G2-001	Consider other water related natural disasters such as erosion, cyclone, etc in drawing up the risk mitigation options
G2-002	Ensure that planning, implementation and maintenance of roads, highways, railways and cross drainage structures, bridges and flood mitigation embankments and appurtenant structures and water ways are done in an integrated approach with emphasis on unimpeded drainage
G2-003	Enhance knowledge base and technological capability of monitoring flood vulnerability and real time management of flood hazards by establishing a cell and appropriate institutional linkages with specialist institutions such as BUET, IWM and RRI, etc.
G2-004	Consider cyclonic surge flood drainage for designing coastal roads with the provision of cross drainage structure and overtopping
G2-005	For tackling flood and emergency situation, provide the executing agency with authority to procure services through short notice tendering; amend the Public Procurement Regulations (PPR 2003) to include such provisions.
G2-006	Develop strong public and private sector institutions through inter-organization linkages and sharing responsibilities
G2-007	For better institutional co-ordination, rename Ministry of Communications as Ministry of Surface Transport
Structural	Measures
G2-008	Construct flood fuses at predetermined locations on roads and embankments and operate these on the basis of real time flood forecasting in order to reduce flood damage
G2-009	Metal coastal polders crowns to facilitate rescue and relief operations
G2-0010	Raise railways in flood prone areas above Highest Flood Level on a priority basis
G2-011	Undertake protection of embankments following guidelines in worst affected locations through stabilisation / slope protection measures e.g. Geo-textile and CC blocks; and in less affected locations through plantation /turfing
G2-012	Provide adequate opening in the bridges and the drainage structures for quick passage of floodwater.
Non-Structural Measures	

G2-013	Put in place a multi-modal integrated transport policy
G2-014	Carry out a comprehensive study including drainage modelling and environmental analysis
G2-015	Prepare a detailed guideline for the studies on assessment of flooding impact of development works in the transportation sector

G2-017	Extend the present flood forecasting system to cover the transportation network and facilities	
G2-018	Monitoring of hydraulic and morphological conditions of the rivers on which major bridges like Hardinge, Lalan Shah, Bhairab, Meghna and Rupsha were constructed regularly through establishing bridge inspection and flood monitoring unit and having a morphological modelling programme.	
G2-019	Strengthen hydrological data collection network and agency	
G2-020	Formulate a National Policy to protect the waterways and determine fix-up the level of fixed structures (roads, railways).	
G2-021	Redefine navigation headway clearance at different locations	
G2-022	Develop strong public and private sector institutions through inter-organizational linkages and sharing responsibilities.	
Flood Preparedness		
General M	Ieasures	
G2-023	Preserve buffer stock of construction materials and bailey bridges to face emergency	
G2-024	Strengthen coordination among RHD, LGED, BR and other agencies.	
G2-025	Ensure that BRTA acts as a regulatory body; if necessary, privatise fitness and registration process.	
G2-026	Construct bus and launch terminals in such a way that these may be used as flood shelters.	
G2-027	Make more allocations for shipping sector to have ensure maintenance program for river dredging; procure more dredgers	
G2-028	Give the responsibility of dredging/ re-excavation/digging of rural internal navigation channels at local level (included in the master plan) to LGED/BWDB	
G2-029	Ensure private sector participation in route maintenance; ensure total leasing of dredging and route operation	
G2-030	Ensure improvement of drainage system and regular maintenance in each city/town	
Structural Measures		
G2-031	Ensure slope protection of approach roads to bridges / culverts using measures such as CC Blocks, geo-textile, mattress gabion and for flood embankment by growing turfs like vetiver (Kashful)	
G2-032	Provide causeways (Irish crossing) in roads in the flash flood areas	

Recommendations 18

Remove obstructions from and stop encroachments in waterways near bridges. Promulgate

For National and Regional Highways, provide asphalt concrete pavement with hard

Upgrade at least one road to above the flood level in each union with adequate cross-

G2-033

G2-034

G2-035

necessary regulations

drainage provisions

shoulders

G2-036	Provide flood overflow system along submersible roads
G2-037	For flood free roads, adopt adequate flood flow openings in order to ensure unimpeded drainage
G2-038	Implement flood shelters/flood refuge along with road construction
G2-039	Before and during implementation of dredging, carry out impact study for adversities in the river regime
G2-040	Modernise and improve existing major river port terminals and also construct new ones as required
G2-041	Encourage and implement river loop cuts; ensure proper study of the impact of loop cuts on other areas and study their long-term sustainability by morphological modelling studies
G2-042	Undertake Gorai and Kalni-Kushiyara dredging
G2-043	Unplanned infrastructure quite often deteriorates siltation condition. Undertake measures to prevent siltation. Carry out strategic dredging to prevent siltation of navigation routes
G2-044	Preserve natural drainage around all airports (Nikunja created obstacle to ZIA drainage).
G2-045	Keep flood free Tejgaon airport operational along with its surroundings for emergency relief operations; remove unauthorised/ high-rise buildings in adjacent areas.
G2-046	Construct flood embankments around all the flood prone airports of the country; carry out appropriate drainage impact studies
G2-047	Complete Patenga Coastal Embankment
G2-048	Upgrade, improve and maintain Cox's Bazar Airport for disaster management operations
G2-049	Implement Dhaka Integrated Flood Embankment (Eastern By-Pass) project as a priority project
G2-050	Re-excavate existing drainage canals – especially khals in and around Dhaka city.
G2-051	Remove encroachment /constriction of natural drainage
G2-052	Protect important cities and towns from flood and drainage congestion
G2-053	Resuscitate drainage canal system within the cities/towns for removing drainage congestion and for navigation if possible

Non-Structural Measures

G2-054	Ensure that JMBA, RHD and Railway install flood monitoring cell and use JMBA morphological study experience
G2-055	Monitor regularly the hydraulic and morphological conditions of rivers on which major Bridges like Paksey, Bhairab, Meghna and Rupsha were constructed through establishing bridge inspection and flood monitoring unit and having Morphological modelling programme
G2-056	Enact regulations/legislations to regulate plying of all types of vehicles over submerged roads

G2-057	Include appropriate provisions in PCPs for hydraulic, morphological and engineering investigations and studies
G2-058	Check plying of overloaded vehicles through strong regulations
G2-059	Regularly undertake pre-flood inspection and preventive repairs.
G2-060	Carry out comprehensive river morphology study for determining the causes for the deterioration of navigability due to siltation
G2-061	Monitor and select channel routes in big rivers through appropriate hydraulic study
G2-062	Develop strategic master plan for navigability improvement through dredging programmes
G2-063	Reclassify waterways and redistribute responsibilities amongst organisations such as BWDB, IWTA, LGED, etc.
G2-064	Enact regulations for private dredging and provide authority to an appropriate body to take punitive measures.
G2-065	Modernise mechanised boats' registrations and regulations
G2-066	Enhance cargo handling capacity of the international airports for efficient handling of relief goods
G2-067	Allow handling of Relief Cargo flights by Civil Aviation Authority, with information to Foreign Ministry and PMO (Armed Forces Division)
G2-068	Computerise operation of drainage system based on Drainage models

Flood Response

General Measures

G2-069 Delegate administrative and financial power to field officers for quick protection and restoration works during flood emergencies.

Non-Structural Measures

G2-070 Bring small air-crafts belonging to private sector into the relief net

Recommendations of Working Group 3

Impact of Flood on Agriculture, Livestock, Fisheries & Industries Sectors and Mitigation Options

Day 1: Tuesday, September 7, 2004

Chair: Mr. M.K. Anwar, MP, Hon'ble Minister for Agriculture

Co-Chair: Mr. Abdullah Al Noman, MP, Hon'ble Minister for Fisheries and Livestock

Day 2: Wednesday, September 8, 2004

Chair: Mr. Shahjahan Seraj, Hon'ble Minister for Jute and Textile

Co-Chair: Mr. Md. Abdus Salam Pintu, MP, Hon'ble Deputy Minister for Industries

Papers Presented:

1. 2004 Floods and the Industries of Bangladesh by Col. M. M. Jahangir psc (rtd), The Federation of Bangladesh Chambers of Commerce & Industry (FBCCI)

- Impact of Flood on Agriculture and Mitigation Options by Md. Tariq Hassan, Director General & Md. Wasiuzzaman Akand, Director Training, Department of Agricultural Extension
- 3. Options for Flood Risks and Damage Reduction for Fisheries Sector by **Dr. Md. Giasuddin Khan & Mr. Syed Arif Azad,** Department of Fisheries
- **4.** Impact of Flood on Livestock & Mitigation Options by Department of Livestock Services by **Dr. Md. Abul Kalam**, Upazila Livestock Officer, DLS.
- 5. Impact of Flood on Dairy Farming and Mitigation Options by **Mohammad Younus Miah**, President, Bangladesh Dairy Owners Association
- 6. Impact of Flood on the Garments Industry and Mitigation Options by Research Cell, BGMEA

Recommendations Flood Preparedness

General Measures

G3-001	Continuously monitor major infrastructure, e.g., Jamuna Bridge, to detect adverse effects on erosion and take remedial measures
G3-002	Facilitate additional investment for flood proofing construction through appropriate credit facilities and construction codes as appropriate; also for build-up of strategic reserve
G3-003	Facilitate local government & community involvement in flood preparedness activities through participatory process
Structural	Measures
G3-004	Raise mud-built platforms, perimeter of ponds, extra floors in schools (in old and new ones as appropriate) & factory buildings as shelters for livestock, poultry, machineries, inventories, etc. Take extra care of saline zone industries in order to minimize the corrosive action of saline water.
G3-005	Use nets, cages and bamboo-made 'bana' to prevent fish migration
G3-006	Construct roads higher than the flood level
G3-007	Make road, embankment & similar infrastructure environment-friendly in general, and fish-friendly, in particular, through appropriate and adequate appurtenant structures
G3-008	Use concrete blocks of sand and cement to lower construction costs, minimise sand carpeting and keep rivers more navigable
G3-009	Plant suitable trees species for preventing soil erosion along roads and embankments
G3-010	Plant fodder trees to provide fodder and also fuel in times of emergency
Non-Struc	tural Measures
G3-011	Ensure supply of strategic inputs such as, feed and drugs for livestock, seed and seedlings for crops. To this end, build up strategic reserves of feed, medicines & seeds and maintain these at various admin. levels through DAE, DLS, respective associations, etc.
G3-012	Undertake R&D on shorter crop cycles, problems of sand carpeting and appropriate crop varieties
G3-013	Regulate feed and veterinary drugs market in times of floods
G3-014	Ensure emergency vaccination programmes through mobilisation of veterinary teams
G3-015	Facilitate communication in times of floods, provide for several mechanised boats at an appropriate admin. level (village/union)
G3-016	Ensure gender dimensions of production activities and flood proofing
G3-017	Facilitate land zoning for settlement purposes, resettlement of distressed people, specific production activities, such as dairy farming through appropriate laws, rules and procedures, as necessary
G3-018	Institute more dependable & flexible Early Warning System (EWS) by incorporating as

Recommendations 22

many relevant factors as possible

- G3-019 Disseminate flood forecast and warning messages in simple and easy language through all national and regional level media
- G3-020 Ensure that flood early warning is as much region and location specific as possible
- G3-021 Involve local government in dissemination of early warning

Post- Flood Reconstruction and Rehabilitation

Non-Structural Measures

G3-035

Non-Structural Measures	
G3-022	Damage assessment is often inaccurate. For rehabilitation purpose, estimate asset loss properly through independent, properly trained assessors, transparent book keeping and validation through sample surveys
G3-023	Take into account both positive and negative effects of flood during damage assessment
G3-024	Identify most severely affected - by and large the poor, the weak and the marginal groups. Ensure that they are the main focus of rehabilitation
G3-025	Ensure methodological improvement in assessing damages to the poor, as benchmarking makes all the difference
G3-026	Facilitate risk insurance for various sectors. Make settlement of insurance claims easier
G3-027	Provide credit, if necessary, on easy terms. Use refinancing and rescheduling facilities as necessary. If needed, provide appropriate legal cover
G3-028	Underwrite provisions for consumption loans in credit operations of financial institutions, if necessary.
G3-029	Create Risk Management Fund in revenue budget of ministries with stringent conditions of utilisation during disaster emergencies.
G3-030	Create enabling conditions for voluntary fund creation by community for use only during emergency
G3-031	No recommendations but questions were raised on how beneficiaries of help/grants/support may pay back to community once production resumes; could be no retrenchment promise by industrialists for a year or farmers paying back seeds or its value in future. Some of this can be part of a community emergency fund that will lessen need for immediate help from government during future crises
G3-032	Facilitate IGAs and micro credit after flood. If necessary, use central Zakat funds as well as encourage individuals to contribute to Voluntary Community Fund
G3-033	Lack of coordination is a major impediment. To overcome this, each year within a specific date, inform Local Governments of all public interventions including their budgets under their geographical jurisdiction in order to scrutinize overlapping, remove lack of coordination and finalise through their vetting. Build local government capacity in this regard.
G3-034	Most policies do not include disaster risk reduction provisions. Revise and make these consistent with one another. Revise PoAs also accordingly. Provide legal cover for these major changes as soon as possible.

Recommendations 23

industries outside MoI during emergencies

Delineate administrative responsibility for crops outside the purview of MoA, and

Recommendations Of Working Group 4

Impact of Flood on Housing, Urban Planning, Utilities (Water Supply, Sanitation) & Environment and Mitigation Options

Day 1: Tuesday, September 7, 2004

Chair: Mr. Tariqul Islam, MP, Hon'ble Minister for Environment & Forest

Co-Chair: Mr. Aman Ullah Aman, MP, Hon'ble State Minister for Labour &

Employment

Day 2: Wednesday, September 8, 2004

Chair: Mr. Alamgir Kabir, MP, Hon'ble State Minister for Housing & Works

Co-Chair: Mr. Zafrul Islam Chawdhury, MP, Hon'ble State Minister for Environment

& Forest

Papers Presented:

- Impact of Flood on Water Supply, Sanitation, Drainage of Dhaka City and Mitigation Options by Mr. A.N.H Akhtar Hossain, PEng. Managing Director, Dr. Kazi Ali Azam, Deputy Managing Director and Mr. Md. Serajuddin, Superintending Engineer, Dhaka Water Supply & Sewerage Authority
- Impact of Flood on Rural Water Supply & Sanitation and Mitigation Options by Mr. Amanullah-al-Mahmood, Superintending Engineer, DPHE
- 3. Impact of Flood on Environment and Mitigation Options by Mr. Khan M Ibrahim Hossain, Additional Secretary, Govt. of Bangladesh and Dr. Mostafa Kamal Farooque, Director General, Department of Environment (DoE)
- 4. Global Climate Change and Floods in Bangladesh: Mitigation Options by **Dr Mahfuzul Haque**, Joint Secretary, Ministry of Environment and Forests
- 5. Impact of Flood on Forest Resources and Mitigation Options by **Mr. M. Anwarul Islam**, Chief Conservator of Forests, Forest Department
- Impact of Flood On Housing and Flood Shelters and Mitigation Options by Mr. A. F. M. Manzurul Islam, Chief Engineer, Public Works Department
- 7. Flood Impact Mitigation in Cities through Landuse Planning by **Mr. K.M. Maniruzzaman**, Asociate Professor and Head, Dept. of Urban and Regional Planning, Bangladesh University of Engineering and Technology
- 8. Impact of Flood and National Housing Policy by **Mr. ATM Ataur Rahman**, Chairman, National Housing Authority
- 9. Implications of Flood and Dhaka City Planning by Md. Shahid Alam, Chairman, RAJUK

Recommendations Flood Management and Mitigation

General Measures

G4-001	Update Water Supply and Sanitation Policy, 1998 through addressing disaster management issues
G4-002	Ensure integrated planning
G4-003	Ensure coordination among the concerned agencies for better preparedness and management of floods in urban areas
G4-004	Ensure that only one organization has the authority & responsibility for developing & maintaining the drainage system of Dhaka. Apply the same principle to other metropolitan cities.
G4-005	Besides capital investment, ensure non-capital intensive measures
G4-006	Ensure comprehensive master plan for disaster management for all urban areas, including Dhaka city
G4-007	Update and integrate the Dhaka city sewerage master plan & drainage master plan
G4-008	Foster close cooperation between Bangladesh and upper riparian states such as India and Nepal
G4-009	Seek international cooperation for mitigation of impact due to global climate change
G4-010	Ensure that EIAs for industries take flood into consideration and are reviewed by an independent committee
G4-011	Strengthen DOE
G4-012	Seek increased assistance from Global Environment Facility (GEF) on climate change mitigation and adaptation measures
G4-013	Conduct a study in order to examine co-relation between the recent floods and climate change
G4-014	Conduct a full-scale Environmental Impact Assessment (EIA) of the 2004 floods with suggested recommendations to overcome difficulties
G4-015	Undertake necessary preparatory work in order to enlist in the agenda of the up-coming climate change related meetings, issues related to "environmental refugees" due to climate change and relaxation of immigration laws of the developed countries to accommodate such refugees
G4-016	Revisit the existing laws and regulations and frame new laws in order to prohibit actions causing climate change
G4-017	Undertake studies on sector-specific vulnerability and adaptation to climate change and mitigation measures
G4-018	Implement development projects aimed at promotion of alternate and renewable sources of energy
G4-019	Establish coordination among all sectoral agencies on climate change related issues

G4-020 Accelerate activities of the Designated National Authority (DNA) and develop projects under Clean Development Mechanism (CDM)

G4-021 Raise the most vulnerable nursery sites through earth filling

G4-022 Monitor NGO activities

G4-023 Ensure decentralization of urbanization & proper urban planning for rural townships / Growth centres

Flood Preparedness

General Measures

G4-024	Stop indiscriminate housing in the flood plains, villages. Immediately start planned village programme & regulate rural housing
G4-025	Consider alternative sources of drinking water, including rain water harvesting and reserve ponds with raised embankment
G4-026	Stop box culvert construction
G4-027	Make provision for waste water treatment plant compulsory for industries
G4-028	Establish new nurseries at heights above the maximum flood height level
G4-029	Raise more flood-resistant species in the nurseries of flood-prone areas. Similarly plant more flood-resistant and comparatively taller species
G4-030	Construct floating nurseries
G4-031	Enhance coastal green belt programmes
G4-032	Make flood (disaster) risk mitigation through land use planning an integral part of land use planning process
G4-033	Protect rivers from encroachment
G4-034	Impose restriction on further industrialization in and around Metro Dhaka
G4-035	Review and update DMDP plan (structure plan and urban area plan)
G4-036	Ensure institutional reform and adequate manpower to enhance the capacity of RAJUK

Structural Measures

G4-037	Develop appropriate technology with local adaptation for raising tube wells and, honour indigenous knowledge
G4-038	Install at least 2 tube wells in each flood -prone village with raised platforms at feasible strategic location (growth center, educational institute).
G4-039	Construct immediately a sewerage treatment plant to make the Begunbari khal pollution free
G4-040	Keep and maintain the existing wetlands in and around the natural canals as retention ponds.

G4-041	Construct pumping stations on an emergency basis at Rampura & Janapath with sufficient retention pond area. In particular, maintain Hatir Jheel as a retention pond in front of Rampura Regulator
G4-042	Restore and maintain all wet lands
G4-043	Ensure EIA for drainage before communication infrastructure development
G4-044	Ensure sufficient open space and water bodies in residential area development plans (both private and public)
G4-045	Restore all Canals/Khals/Lakes in Dhaka City
G4-046	Undertake regular dredging of rivers around Metro Dhaka
G4-047	Construct retention ponds by acquiring land and maintain these properly
G4-048	Construct all structures including shelter, schools, health centers above maximum flood level
G4-049	Update Building Construction Act 1952, with punitive provision for hill cutting. Implement Wetland Act 2000 and Town Improvement Act 1953
G4-050	Construct school buildings with vertical expansion for optimum use of land
G4-051	Ensure that building construction considers all disasters, including flood, cyclone, storm surge, earthquake and land slide
G4-052	Explore innovative technologies such as floating construction

Non-Structural Measures

G4-054 Increase manpower of DPHE including capacity building G4-055 Build awareness through dissemination of IEC materials on water and sanitation G4-056 Strengthen information management system of DPHE to ensure prompt emergency mitigation (e-mail, fax, mobile phone, etc at Upazila level) G4-057 Activate Dhaka city disaster management committee G4-058 Formulate and implement appropriate and comprehensive national land use plan G4-059 Make urban land use planning mandatory G4-06 Enforce Wetland Act properly. Update the Act to minimize legal loop holes. G4-061 Strengthen legal provisions for land use control G4-062 Use more local expertise in urban planning and address local situations G4-063 Impose restriction on dense industrialization G4-064 Ensure sufficient open space and water bodies in residential area development plans (both private and public)	G4-053	Develop an emergency preparedness plan
G4-056 Strengthen information management system of DPHE to ensure prompt emergency mitigation (e-mail, fax, mobile phone, etc at Upazila level) G4-057 Activate Dhaka city disaster management committee G4-058 Formulate and implement appropriate and comprehensive national land use plan G4-059 Make urban land use planning mandatory G4-06 Enforce Wetland Act properly. Update the Act to minimize legal loop holes. G4-061 Strengthen legal provisions for land use control G4-062 Use more local expertise in urban planning and address local situations G4-063 Impose restriction on dense industrialization G4-064 Ensure sufficient open space and water bodies in residential area development plans (both	G4-054	Increase manpower of DPHE including capacity building
mitigation (e-mail, fax, mobile phone, etc at Upazila level) G4-057 Activate Dhaka city disaster management committee G4-058 Formulate and implement appropriate and comprehensive national land use plan G4-059 Make urban land use planning mandatory G4-06 Enforce Wetland Act properly. Update the Act to minimize legal loop holes. G4-061 Strengthen legal provisions for land use control G4-062 Use more local expertise in urban planning and address local situations G4-063 Impose restriction on dense industrialization G4-064 Ensure sufficient open space and water bodies in residential area development plans (both	G4-055	Build awareness through dissemination of IEC materials on water and sanitation
G4-058 Formulate and implement appropriate and comprehensive national land use plan G4-059 Make urban land use planning mandatory G4-06 Enforce Wetland Act properly. Update the Act to minimize legal loop holes. G4-061 Strengthen legal provisions for land use control G4-062 Use more local expertise in urban planning and address local situations G4-063 Impose restriction on dense industrialization G4-064 Ensure sufficient open space and water bodies in residential area development plans (both	G4-056	
G4-059 Make urban land use planning mandatory G4-06 Enforce Wetland Act properly. Update the Act to minimize legal loop holes. G4-061 Strengthen legal provisions for land use control G4-062 Use more local expertise in urban planning and address local situations G4-063 Impose restriction on dense industrialization G4-064 Ensure sufficient open space and water bodies in residential area development plans (both	G4-057	Activate Dhaka city disaster management committee
G4-06 Enforce Wetland Act properly. Update the Act to minimize legal loop holes. G4-061 Strengthen legal provisions for land use control G4-062 Use more local expertise in urban planning and address local situations G4-063 Impose restriction on dense industrialization G4-064 Ensure sufficient open space and water bodies in residential area development plans (both	G4-058	Formulate and implement appropriate and comprehensive national land use plan
G4-061 Strengthen legal provisions for land use control G4-062 Use more local expertise in urban planning and address local situations G4-063 Impose restriction on dense industrialization G4-064 Ensure sufficient open space and water bodies in residential area development plans (both	G4-059	Make urban land use planning mandatory
G4-062 Use more local expertise in urban planning and address local situations G4-063 Impose restriction on dense industrialization G4-064 Ensure sufficient open space and water bodies in residential area development plans (both	G4-06	Enforce Wetland Act properly. Update the Act to minimize legal loop holes.
G4-063 Impose restriction on dense industrialization G4-064 Ensure sufficient open space and water bodies in residential area development plans (both	G4-061	Strengthen legal provisions for land use control
G4-064 Ensure sufficient open space and water bodies in residential area development plans (both	G4-062	Use more local expertise in urban planning and address local situations
	G4-063	Impose restriction on dense industrialization
	G4-064	

G4-065	Prepare urban area plan for each city and implement the plan
G4-066	Ensure comprehensive EIA before any flood control structure is implemented
G4-067	Streamline update of town plans and monitoring of implementation
G4-068	Encourage planned growth of small towns as service centres for rural areas
G4-069	Promote the idea of compact township to reduce haphazard settlement expansion.
G4-070	Legalise the BNBC 1993.
G4-071	Approve and enforce the Building Construction Rule, 2004

Recommendations Of Working Group 5 Impact of Flood on Social Services, Law & Order and Mitigation Options

Day 1: Tuesday, September 7, 2004

Chair: Mr. Ziaul Haq Zia, MP, Hon'ble State Minister for Local Govt. Rural

Development & Co-operatives

Day 2: Wednesday, September 8, 2004

Chair: Mr. A. N. M. Ehsanul Haq Milon, MP, Hon'ble State Minister for Education

Papers Presented:

1. Impact of Flood on Primary Education and Mitigation Options by **Dr. Aslam Alam**, Project Director, IDEAL Project, Department of Primary Education

- 2. Impact of Flood on Health and Hygiene in Rural and Urban Areas and Mitigation Options by Professor **Dr. Md. Mizanur Rahman,** Director General of Health Service et al
- 3. Impact of Flood on Women and Children in Bangladesh by **Ms. Yeameen Akbory**, Project Director, Ministry of Women and Children Affairs
- 4. Community Participation in Flood Management by **Dr. Riaz Khan, Mr. Ahmadul Hassan, Mr. S.H.M. Fakhruddin,** CEGIS

Recommendations Flood Preparedness

Structural Measures

G5-001	Raise the playground of schools above the highest flood level wherever possible
G5-002	Construct 3/4 storied Cluster Residential Housing above the highest flood level in the flood prone areas having facilities for schooling, health care, market, etc as rural township

Non-Structural Measures

G5-003	Carryout impact assessment study for flood damage
G5-004	Prepare guidelines for disaster damage assessment
G5-005	Undertake vulnerability analysis of different communities, structures, etc
G5-006	Prepare a standing order on roles and responsibilities of education sector officials/ Management Committee/Governing Body office bearers
G5-007	Install and maintain an effective information system
G5-008	Identify schools used as flood shelters
G5-009	Organise training programmes on disaster management for heads of institutions and chairmen of school management committees
G5-010	Update disaster education curriculum
G5-011	Incorporate health education in the curriculum
G5-012	Develop disaster coping strategies
G5-013	Create awareness and community participation among the flood-prone people

Flood Response

Structural Measures

G5-014	Construct new health facilities above flood levels.
G5-015	Construct innovative latrines to avoid contamination of flood water

Non-Structural Measures

G3-010	Deploy forces as necessary
G5-017	Involve the local community and local administration at district and upazila level; coordinate at Union Parishad level
G5-018	Introduce community police and employ them for maintaining law and order
G5-019	Develop a code of ethics for the print and electronic media

G5-020	Develop guidelines for electronic media for disaster preparedness
G5-021	Ensure regular and timely weather forecasting
G5-022	Ensure positive information and reporting in the newspapers
G5-023	Highlight vital instructions in the media for people to follow in areas such as safety of life health, hygiene, mother & child care & safety, availavity of medicines, snake bite, diseases etc. Publicise crop damages & rehabilitation programme.
G5-024	Prepare local contingency plan for flood prone zones [Components: (a) Early warning and quick dissemination of message, (b) evacuation plan, (c) plan for protection of life community and household resources including live stock, (d) standard guidelines for flood shelters with respect to space per capita, toilet facility for male and female, privacy cleaning, sanitation, vector control, water supply, facility for medical services and health education, security, special protection for children; (d) food supply plan with respect to cooking, safety, adequacy, balance, age, sex and vulnerability and distribution method, (d) transportation, (e) continuing availability of basic services (health, family planning nutrition), (f) communication and coordination within and between departments and with higher levels, (g) post-flood rehabilitation plan including special credits for women entrepreneurs
G5-025	Provide adequate fund and administrative authority to district and upazila health managers for emergency purchase, repair or rental through Shastha Sheba Unnayan Committee.
G5-026	Improve inter-sectoral coordination among different departments (viz. with customs)
G5-027	Provide EPR training to health personnel
G5-028	Prepare long term appropriate and sustainable solutions for water supply, sewerage system and garbage disposal in urban areas
G5-029	Provide health education covering flood and disaster related health problems.

Recommendations Of Working Group 6 Impact of Flood on Economy, Major Infrastructures & Livelihood and Mitigation Options

Day 1: Tuesday, September 7, 2004

Chair: Barrister Aminul Haque, MP, Hon'ble Minister for Post &

Telecommunication

Co-Chair: Mr. Anwarul Kabir Talukdar, MP, Hon'ble State Minister for Planning &

Finance

Day 2: Wednesday, September 8, 2004

Chair: Mr. Iqbal Hassan Mahmud, MP, Hon'ble State Minister for Power, Energy

& Mineral Resources

Co-Chair: Mr. Shah Mohammad Abul Hossain, MP, Hon'ble State Minister for

Finance & Planning

Papers Presented:

 Macroeconomic Impact of Flood in Bangladesh: Some Thoughts and Recommendations, by Dr. Quazi Mesbahuddin Ahmed, Member, Dr. M. Ismail Hossain, Consultant & Dr. Bazlul Haque Khondoker, Consultant, General Economics Division, Planning Commission

- 2. Impact of Flood on Power Sector and Mitigation Options: BPDB's Perspective by **Mr. Md. Abdul Muttalib,** Member, P&D, Bangladesh Power Development Board
- 3. Impact of Flood on Power Sector & Mitigation Options by **Mr. Syed Sarwar Hussain**, Executive Director, Rural Electrification Board
- Impact of Flood on Telecommunications & Mitigation Options by BTTB by Engr. Md.
 Monwar Hossain, GM / Project Director, Submarine Cable Project, BTTB, Ministry of Posts & Telecommunications
- Mobilization of External Resources for Flood Rehabilitation By Mr. M. A. Muktadir Mazumder, Joint Chief, Economic Relations Division (ERD), Ministry Of Finance

Recommendations Flood Preparedness

General Measures

- G6-001 Examine the existing development policies and reformulate them in the context of recent flood. Ensure that the initiative in this regard is taken by the Ministry of Finance & Planning
- G6-002 Make provision for an emergency special fund in the annual budget for disaster management and rehabilitation and reallocate funds from one area to another if this special fund is found inadequate. Also generate additional funds through lottery or any other legal means and in rest the unspent amount of this fund to generate additional fund
- G6-003 Ask Planning Commission to follow simplified project processing mechanism in order to help quick assessment and expeditious implementation of disaster rehabilitation activities
- G6-004 Delegate more administrative and financial power to the local administration and local level officials of different departments through amending the existing Public Procurement Regulation.

Structural Measures

- G6-005 Construct different installations of important utility services e.g. Power, T&T, Gas, Water Supply, etc installations at an elevation higher than the maximum flood level
- G6-006 Revise vertical clearance for distribution lines in the flood prone areas
- G6-007 Connect all Upazilas and Growth Centres with the district H/Q through digital radio links in the flood prone areas

Non-Structural Measures

- G6-008 Develop appropriate expansionary economic policy that incorporates Disaster Risk Management best practices.
- G6-009 Develop in house capacity through BBS for rapid assessment of macroeconomic losses caused by natural disasters. Conduct household income and expenditure surveys as frequently as possible.
- G6-010 Involve private sector in risk analysis and risk reduction studies.
- G6-011 Ensure separate specifications for electrical service connections in the flood prone areas.
- G6-012 Ensure capacity building for emergency infrastructure e.g. Gas, Power, T&T etc. maintenance work.
- G6-013 Ask BTTB mobile network to give priority to flood prone areas.
- G6-014 Allocate funds for emergency restoration and rehabilitation works at the local administrative level.

Flood Response

Non-Structural Measures

G6-015 Build an effective and timely flood warning and flood forecasting system based on modern technology. Ensure dissemination of Early Warning to all stakeholders.

Post-Flood Reconstruction and Rehabilitation


Non-Structural Measures

G6-016 Speedily implement rehabilitation projects and ensure transparent use of funds.
 G6-017 For facilitating income generation for the rural poor, start rehabilitation in the rural areas immediately.
 G6-018 Ensure the availability of adequate critical inputs to the farmers such as seeds, fertilizer, agricultural credit, power, diesel and equipments through appropriate institutional mechanism.
 G6-019 Re-introduce of KABIKHA and similar types of programmes during the post-disaster

Recommendations 34

lational Workshop on Options for Flood Risks and Damage Reduction in Bangladesh	
Glimpses of the Workshop	





Mr. M. Saifur Rahman, Hon'ble Finance and Planning Minister, Government of Bangladesh, delivering his speech at the inaugural session of the Workshop



Closing session of the workshop



























Implementation Matrix

The implementation matrix should be regarded as only preliminary and indicative. The matrix would be finalized after further consultation with concerned Ministries and organizations

Keynote Paper 1: An Overview on Impacts of Flood in Bangladesh and Options for Mitigation

Code	Recommendations	Linkage	Time	Responsible	Human	Fund	Probable Dev.	Remarks						
No.			Frame	Ministry/Dept/Org.	Resource	Million	Partners							
			(Month)	J 1 6		US\$								
	Flood Management and Mitigation													
	General Measures													
K1-001	Regional cooperation: As more than 90% of the flood flow originate from outside the country, Bangladesh alone cannot solve the flood problem. For effective flood management, basin-wide approach with concerted regional participation may be pursued. A regional flood management initiative should be initiated with participation from all coriparian countries.	G1-008 G4-008	6	MoWR/MoFA	WARPO/ JRC	1.0	GoB/UNDP/ WB/ADB	SAARC/ BIMTEC forums could be utilised, Track-2 initiative should be further strengthen.						
K1-002	The Indian River Link Project: The proposed Indian river link project would be a disaster for the society, economy and ecology of Bangladesh. Immediate actions are required to foster dialogue with the Indian side on this issue. There		6	MoWR/MoFA	WARPO/ JRC	1.0	GoB/WB/ADB	Civil Society should be mobilised to foster people to people contact. Scientific and academic institution should initiate research programmes. Media has						

Code No.	Recommendations	Linkage	Time Frame (Month)	Responsible Ministry/Dept/Org.	Human Resource	Fund Million US\$	Probable Dev. Partners	Remarks
	should also be an initiative from the civil society, academicians, scientists and professionals on both sides of the border to develop awareness regarding the probable adverse effects of the proposed project. Scientific studies may be undertaken to assess all the probable impact of the Indian River Interlink Project. The international community may also be apprised of the viewpoints of Bangladesh.							an important role.
General M	easures		Flo	od Preparedno	ess			
K1-003	Flood zoning and risk mapping: A comprehensive approach is required to develop flood zoning and risk maps. All development activities in the floodplains should be coordinated based on these	G1-021	12	SoB/BWDB/MoL/ MoA/SRI	Consultants	2	GoN/GoB/ADB /WB/JICA	This may be included in the on going CDMP
K1-004	Rationalization and adequate maintenance of existing FCD projects: for prevention of any failure of flood protection embankments or infrastructure, mitigate adverse impact on unprotected areas, by making	G1-013	6	BWDB	Planning cell of agency	0.25	GoN/GoB/ADB /WB/JICA	WMIP project would support this initiative

Code No.	Recommendations	Linkage	Time Frame (Month)	Responsible Ministry/Dept/Org.	Human Resource	Fund Million US\$	Probable Dev. Partners	Remarks
	existing infrastructure for drainage							
	(sluices, drainage channels etc.) functional							
K1-005	Flood management modeling: development options in the floodplains should be studied in an integrated and scientific manner.	G1-026		MoWR/ MoLGRDC/ Planning Commission	IWM/ BWDB	On-going	GoN/GoB/ADB /WB/JICA	Existing models to be updated with recent topographic data of flood plains. P C should issue directive.
K1-006	Erosion prediction and monitoring: available modeling integrated with remote sensing and GIS technology for a nation-wide erosion prediction and monitoring should be immediate instituted	G1-026	24	MoWR	IWM	On-going	GoN/GoB/ADB /WB/JICA	On-going project of BWDB. Further expansion of the project is required to cover the entire country.
K1-007	Drainage Improvement: The natural drainage need to dredged and made free from encroachment to bring back the original conveyance capacity. Canal Digging program may be strengthened with proper technical guidelines and effective monitoring.		12	MoWR	Existing Resources of BWDB	700	UNDP/ADB/W B/GoN/GoB	Nation-wide programme with people's participation.
K1-008	Off-take Maintenance: It is		12	MoWR/	BWDB/	1	UNDP/ADB/W	Coordination between

Code No.	Recommendations	Linkage	Time Frame (Month)	Responsible Ministry/Dept/Org.	Human Resource	Fund Million US\$	Probable Dev. Partners	Remarks
	important the offtakes of the rivers are regularly dredged to allow flood flow distribution in wider areas.			MoShipping	BIWTA		B/GoN	BWDB and BIWTA is required.
K1-009	Integrated Floodplain Management: It is of utmost importance that all agencies operating in the floodplains should follow an integrated approach on a scientific basis. People of floodplains should be consulted and involved in all phases of development. There should be government guidelines for any development in the floodplains, which would pave the way for an Integrated Floodplain Management.		12	MoWR/ MoLGRDC	Consultants	2.0	UNDP/ADB/W B/GoN	
K1-010	Urban Flood Management: Cities and towns are losing the natural drainage routes and flood retention ponds rapidly. As a result, severe drainage congestion in many of the Towns and Cities has become a common phenomenon. There is a need for immediate actions to free the natural drainage routes from encroachment, and to design and implement		12	MoWR/ MoLGRDC/MoL/ MoEst	BWDB/ City Corporatio n/ DWASA/ CWASA/ DC Office	2.0	UNDP/ADB/W B/GoN	Coordination of activities of various agencies and harmonisation of Sectoral policy is the key.

Code No.	Recommendations	Linkage	Time Frame (Month)	Responsible Ministry/Dept/Org.	Human Resource	Fund Million US\$	Probable Dev. Partners	Remarks
	sustainable drainage management system for each of the urban areas. Proper urban planning should be undertaken for the growth centres and newly developed urban areas, incorporating provisions for urban drainage.							
K1-011	Improvement of Lead-time for Flood Forecast: The existing flood forecasting technology is able to provide short-term (48 hrs) forecasts, which are not sufficient in taking comprehensive flood preparedness/response activities. The lead-time of forecasts could be extended using climate forecasts. The CFAB project has paved the way and the developments made through CFAB should be carried forward.	K1-011 G1-052 G1-025	36	MoD/BMD/BWD B/DAE/DMB	Gatech/ADP C/BMD/BW DB/IWM/C EGIS/DAE/ DMB	5	UNDP/ADB/W B/GoN/USAID	USAID funded project CEAB may be extended.
K1-012	Flood Proofing and Shelters: In many areas of Bangladesh, like the Haor areas, Chalan Beel or the depressions of the south-central region, full flood protection would not be advisable because these kinds of	GI-017	24	BWDB/LGED/LGI /MoL	Consultants/ Planning cells of Agencies	10	GoN/GoB/ADB /WB	

Code No.	measures are not economically viable and at the same time this could result in destruction of the ecologically sensitive wetland environment. Options for flood	Linkage	Time Frame (Month)	Responsible Ministry/Dept/Org.	Human Resource	Fund Million US\$	Probable Dev. Partners	Remarks
	mitigation in these areas should focus on saving people's life and property. Various flood proofing measures could be adopted for the purpose. One of the options may be to build clustered habitats with all the civic amenities. This may be undertaken on a pilot basis under Asrayan Project for the poor in the Haor areas.							
]	Flood Response				
K1-013	Updating and further development of the Standing Orders for Disaster Management should be under taken.		12	MoFDM	Consultant	1.0	WB/GoB	CDMP
K1-014	An ICT based Flood Response system, including a nation-wide network of flood information database by connecting databases of various agencies involved in flood response activities should be developed	G1-023	24	MoFDM	Consultant	2.0	WB/ADB/ JICA/UNDP	Include as a component of CDMP

Code No.	Recommendations	Linkage	Time Frame (Month)	Responsible Ministry/Dept/Org.	Human Resource	Fund Million US\$	Probable Dev. Partners	Remarks
	and implemented. Such a system could be developed based on internet and wireless communication technologies;							
K1-015	Training and capacity building of field officials and community workers, volunteers and NGO staffs in flood fighting and relief activities should be under taken.		24	MoFDM/DMB	Consultant	2.0	WB/ADB/UND P/JICA/GoB	
K1-016	It is imperatives that for implementing a participatory approach in flood disaster management and to make it effective, awareness about any disaster event and the role of all concerned should be clearly understood. For this purposes the government, NGOs and others concerned should undertake concerted efforts. Together with training and capacity building of field officials and community workers, volunteers and NGO staffs in flood fighting and relief activities, the media has a great role to play in all stages of disaster management. The media should play a constructive role by issuing special bulletins			MoIn/MoWR/MoF DM	Existing Resources	1.0	GoB	

Code No.	about the disaster, and making people aware of their responsibility during and after	Linkage	Time Frame (Month)	Responsible Ministry/Dept/Org.	Human Resource	Fund Million US\$	Probable Dev. Partners	Remarks
	the floods.	Post-F	lood Reco	onstruction and	Rehabilita	ntion		
K1-017	Methods and tools for damage assessment: One of the constraints in responding to any disaster and mobilizing resources for reconstruction and rehabilitation is reliable data on flood damage. Measures should be taken to develop tools and methods for generating such data.	G1-066	12	MoFDM/DMB	Consultants	2.0	UNDP/ADB/W B/GoB	
K1-018	Coordination: The limited resources of the government should be properly mobilized and coordinated. For this all agencies working for the post- flood rehabilitation and reconstruction should carry out their activities in a transparent and coordinated manner. There should be a central flood rehabilitation body to	G1-002, G4-002	6	RHD/LGED/BWD B	Planning cell of agencies	3.0	GoB	

Code	Recommendations	Linkage	Time	Responsible	Human	Fund	Probable Dev.	Remarks
No.			Frame	Ministry/Dept/Org.	Resource	Million	Partners	
			(Month)			US\$		
	coordinate such activities.							

Keynote Paper 2: Flood Disaster Management and Risk Reduction in Bangladesh

Code	Recommendations	Linkage	Time	Responsible	Human	Fund	Probable Dev.	Remarks
No.			Frame	Ministry/Dept/Org.	Resource	Million	Partners	
			(month)			US\$		
		Floo	d Manag	gement and Mit	igation			
				,	U			
			Ger	neral Measures				
K2-001	Reducing Risks by improving the economic status of the poor who are vulnerable to natural disasters;	G3-027, G3-028, G3-029	12	MoF&P		2.0	GoB	Appropriate regulations required
K2-002	Reducing Poverty by enhancing the long-term development capacity of the poor vulnerable to natural disasters;			MoF&P		10.0	GoB	Policy directives required
K2-003	Sustainable Development by enabling access to development resources and services for long-term resilience of the targeted households;	G3-027		MoF&P		5.0	GoB	Policy directives required

Keynote Paper 3: The Impact of Flood on the Economy of Bangladesh

Code No.	Recommendations	Linkage	Time Frame (Month)	Responsible Ministry/Dept/Org.	Human Resource	Fund Million US\$	Probable Dev. Partners	Remarks
		Floc	,	gement and Mit	igation	Ουφ	<u> </u>	
		1100	o manag	Sement and with				
			Ger	neral Measures				
K3-001	Economic Recovery: To the extent that the increased disbursements meet the genuine short-run needs of working capital and is paid back in time, a moderate expansionary stance in monetary management in the short run may be desirable for the sake of economic recovery, even if it means violating the rigid IMF prescriptions.		6	MoF&P				
K3-002	Poverty Alleviation: Ensuring food security is an immediate priority in post-flood economic management. Keeping food prices from rising is							

Code	Recommendations	Linkage	Time	Responsible	Human	Fund	Probable Dev.	Remarks
No.			Frame	Ministry/Dept/Org.	Resource	Million	Partners	
			(Month)			US\$		
	only one part; another is to know how							
	to generate enough purchasing power							
	in the hands of the flood-affected poor							
	so that widespread starvation can be							
	avoided.							

Matrix for Implementation of the Recommendation of

National Workshop on Flood Risk and Damage Reduction in Bangladesh

Working Group 1: Flood and Disaster Management and Mitigation Options

Code	Recommendations	Linkage	Time	Responsible	Human	Fund	Probable Dev.	Remarks				
No.			Frame	Ministry/Dept/Org.	Resource	Million	Partners					
			(month)			US\$						
	Flood Management and Mitigation											
			Ger	neral Measures								
G1-001	Set national priorities on comprehensive flood management		6	MoWR/WARPO MoF&P		2.0	GoB/UNDP/ WB/ADB					
G1-002	Ensure coordinated planning, design and construction of all infrastructure in floodplains	G4-002	6	RHD/LGED/ BWDB	Planning Commission /IMED/ Planning Cell of Agencies	3.0	No	A policy directives to be issued by the Planning Commission.				
G1-003	Ensure required fund for maintenance of physical infrastructure (Embankments, regulators, barrages, drainage			GoB		-	No.					

Code No.	Recommendations	Linkage	Time Frame (month)	Responsible Ministry/Dept/Org.	Human Resource	Fund Million US\$	Probable Dev. Partners	Remarks
	canals, etc.)							
G1-004	Ensure risk-based design of projects and ancillary structures		6	MoF&DM/MoWR/ MoC	Design Cell of Agencies	1.0	UNDP/WB/AD B	
G1-005	Integrate disaster risk management into national development process and introduce Disaster Impact Assessment (DIA) for project approval		6	MoF&P/MoF&DM	PC, Planning Cell of Agencies	0.5	UNDP/DFID/A DB/CIDA/ USAID/JICA	Policy and Guidelines to be issued by the Planning Commission
G1-006	Adopt a comprehensive all-risks management programme (initiated through the Comprehensive Disaster Management Programme- CDMP)		6	MoFDM/DMB	Consultants	2	UNDP/ADB/W B/CIDA/DFID/ JICA	CDMP may look into it.
G1-007	Organise a Regional Conference on Flood Management. Include the issue in the ensuing SAARC and BIMSTEC agenda.		6	MoWR/MoFA	JRC/ SA Desk of MoFA	1	UNDP/ADB/ WB/CIDA/GoN /JICA/USAID (OFDA)/ DANIDA	
G1-008	Foster regional cooperation amongst the co-basin countries such as China, Nepal, India, Bangladesh and Bhutan for collaborative management of water and floods of the Ganges, the Brahmaputra and the Meghna River Basins	G4-008	12	MoWR/MoFA	JRC/ SA Desk of MoFA	1	UNDP/ADB/ WB/CIDA/GoN /JICA/ DANIDA/ USAID(OFDA)	

Code No.	Recommendations	Linkage	Time Frame (month)	Responsible Ministry/Dept/Org.	Human Resource	Fund Million US\$	Probable Dev. Partners	Remarks
G1-009	Create suitable institutional framework like River Basin organization (RBO) for the Ganges, the Brahmaputra and the Meghna, involving the co-basin countries of respective rivers		12	MoWR/MoFA	JRC/ SA Desk of MoFA	0.5	GoN/ADB/WB/ CIDAJICA/US AID	
G1-010	Intensify diplomatic efforts to involve the international community in order to facilitate regional cooperation for flood management and improvement of flood forecasting and warning system.		12	MoWR/MoFA/ MoFDM	JRC/ SA Desk of MoFA		GoN/UNDP/ /WB	
G1-011	Urge the co-basin countries to start the process of cooperation by agreeing to establish a mechanism for free flow of all flood related data and information to help improve the flood forecasting and warning system in the individual countries		6	MoFA/ MoWR	JRC/ SA Desk of MoFA	1	GoN/UNDP/ ADB/WB/JICA /USAID/CIDA/ DANIDA	
G1-012	Develop policy guidelines for use of advanced analytical tools like mathematical models and GIS for flood impact assessment in any project to be undertaken in the floodplains		6	MoF/MoP/MoWR/ IWM	Planning Cell of Agencies/ IWM	2	GoN/UNDP/ ADB/WB/JICA /USAID	On-going EMIN project may take up some pilot area.

Code No.	Recommendations	Linkage	Time Frame (month)	Responsible Ministry/Dept/Org.	Human Resource	Fund Million US\$	Probable Dev. Partners	Remarks
			Struc	ctural Measures				
G1-013	Rationalise existing Flood Control and Drainage (FCD) infrastructures		6	BWDB/ LGED	Planning Cell of Concerned Agencies	0.25	GDN/WB/ADB	
G1-014	Re-excavate and de-silt rivers, khals and offtakes of distributaries etc.	G2-050, G4-045	24	BWDB/LGED/ BIWTA	Planning Cell of Concerned Agencies	20	GoN/GoB/ADB /CIDA/JICA	
G1-015	Ensure safe conveyance of cross- boundary flows by channelising and stabilizing of major rivers.		24	BWDB/JRC		10	GoN/GoB/ADB /WB	
G1-016	Ensure flood protection to all towns and cities including Dhaka Eastern Embankment with provision for efficient storm water drainage from city areas.	G2-049, G2-050	24	BWDB/DWASA/ DCC/Munacipality	Planning Cell of Agencies/ Consultants	10	GoN/GoB/ADB /WB	
G1-017	Construct cluster residential housing above high flood levels with all necessary facilities and amenities through dredged filling of 2-3 ha of area in the Haor and flood prone areas. Remodel and redesign existing Asrayan Projects accordingly. In such a situation, relocate one village in an area of 2-3 ha.		24	BWDB/ LGED/LGI / MoL	Planning Cell of Agencies/ Consultants	10	GoN/GoB/ADB /WB	

Code No.	Recommendations	Linkage	Time Frame (month)	Responsible Ministry/Dept/Org.	Human Resource	Fund Million US\$	Probable Dev. Partners	Remarks
			Non-St	ructural Measure	S			
G1-018	Create awareness for community participation in embankment maintenance		12	BWDB/LGED/ LGIs/Disaster Management Committee	Field Offices of Agencies/ NGOs	2	GoN/GoB/ADB /WB/DFID/EU	
G1-019	Promulgate Water Act to regulate all water management activities		24	WARPO	Legal Consultants	1.5	GoN/GoB/ADB /WB	
G1-020	Prepare an updated topographic map of the country with all infrastructure in digital cover		48	SOB/BWDB/ WARPO/ SPARRSO	Outsource to Specialised Organisation /Agency	20	GoN/GoB/ADB /WB/JICA	
G1-021	Undertake flood risk zoning/flood mapping preferably through updating Digital Elevation Model (DEM) based on topographic survey data		12	SOB/BWDB/ WARPO/MoL/ MoA/ SRI	Consultants	2	GoN/GoB/ADB /WB/JICA	
G1-022	Develop a distributed flood information base linking the databases of all agencies involved in flood data collection		12	BWDB/ MoFDM/DMB	Outsource to Specialised Organisation	2	GoN/GoB/ADB /WB/JICA	On going CDMP project may include this component
G1-023	Establish Flood Response System (FRS) to support flood response activities		12	BWDB/ CEGIS/ IWM/ADPC/ BDPC	Outsource to Specialised Organisation	1	GoN/GoB/ADB /WB/JICA/ DANIDA/DFID /UNDP	On going project of FFWS of DANIDA may be further extended
G1-024	Extend the existing flood-		24	BWDB/IWM/	Existing	1	GoN/GoB/ADB	

Code No.	Recommendations	Linkage	Time Frame (month)	Responsible Ministry/Dept/Org.	Human Resource	Fund Million US\$	Probable Dev. Partners	Remarks
	forecasting model in the upstream basins of the major rivers to increase the lead-time of forecast.			IWFM	resources		/WB/JICA/ DANIDA	
G1-025	Improve existing weather forecasting (NWP) and climate prediction along with improvement of lead-time of flood forecast in the short-term (5-7 days), medium-term (20-30 days) and long-term (monthly, seasonal) through developing & introduction of Numeric Weather Prediction Model (NWPM). Continue the ongoing programme on Climate Forecast Application in Bangladesh (CFAB).		36	BWDB/DMB/ BMD/ DAE	On going GATECH, ADPC, BMD, BWDB, DAE, DMB, CEGIS, IWM	5	GoN/GoB/ADB /WB/JICA	On going project CFAB of USAID, needs extension and further resource mobilization
G1-026	Strictly follow the practice of using Flood Management Models and Erosion Forecast Models for flood impact assessment and erosion monitoring		24	BWDB/IWM/WA RPO/LGED/RHD	On going	2	GoN/GoB/ADB /WB/JICA	On going project of BWDB, WARPO need better co- ordination
G1-027	Develop guidelines for rehabilitation of infrastructures		24	Planning Commission	Consultants/ Deptt. Resource	2	GoN/GoB/ADB /WB/JICA	
G1-028	Develop quick flood damage assessment methods and tools	G1-072, G3-022	24	Planning Commission	Consultant	1.5	GoN/GoB/ADB /WB/JICA	

Code No.	Recommendations	Linkage	Time Frame (month)	Responsible Ministry/Dept/Org.	Human Resource	Fund Million US\$	Probable Dev. Partners	Remarks
			Flood	Preparedness	S			
			Ger	neral Measures				
G1-029	Conduct hazard mapping, vulnerability and capacity assessments.	G1-020 G1-021	24	BWDB/DMB/ WARPO	Consultants	2	GoN/GoB/ADB /WB/JICA	This may be included in the on going CDMP
G1-030	Intensify public awareness and advocacy in order to enhance people's capacity to cope with disaster.		60	MoF&DM/DMB	NGOs/ Field offices of Agencies	2	GoN/GoB/ADB /WB/JICA/ DFID	This may be included in the on going CDMP
G1-031	Promote family and community level flood preparedness and contingency planning.		60	MoFDM/DMB/ Disaster Management Committees	NGOs/ Field offices of Agencies	2	GoN/GoB/ADB /WB/JICA/ DFID	This may be included in the on going CDMP
G1-032	Include gender issue in planning and implementation of all aspects related to flood risk management	G3-016	24	MoWR	Planning cell of Agencies	2	UNDP/ADB/ WB/GoN/ DFID	This may be included in the on going CDMP
G1-033	Conduct "lessons learnt workshops" on 2004 flood at different levels.		12	BWDB/IWM	Existing Resources	1	UNDP/ADB/ WB/GoN/ DFID	This may be included in the on going CDMP
G1-034	Take care of special needs of vulnerable groups including the disabled, the children and the elderly.		12	MoHFPW/ MoFDM	Planning cells	1	UNDP/ADB/ WB/GoN/ DFID	
G1-035	Review the standing order on		12	MoFDM/DMB	Consultants	0.5	UNDP/ADB/W	This may be

Code No.	Recommendations	Linkage	Time Frame (month)	Responsible Ministry/Dept/Org.	Human Resource	Fund Million US\$	Probable Dev. Partners	Remarks
	disaster to bring about necessary amendments in the light of the lessons learnt from the 2004 floods.						B/GoN	done under on going CDMP
G1-036	Ensure wide circulation of and strict adherence to Standing Orders on Disaster (SOD) at all levels. Activate all the committees as stated in the SOD and ensure preparation of Action Plans at all levels.		12	DMB	Existing resources	0.5	UNDP/ADB/W B/GoN	This may be done under on going CDMP
G1-037	Incorporate the issues and concerns of river erosion and earthquake in the SOD.		12	DMB	Existing resources	0.5	UNDP/ADB/W B/GoN	This may be done under on going CDMP
G1-038	Develop a Program Management Information System (PMIS) with updated and accurate information on vulnerable population		24	DMB	Consultants	1	UNDP/ADB/W B/GoN	
G1-039	Strengthen the Disaster Management Bureau in terms of manpower and logistics.		24	MoFDM	New recruitment	2	UNDP/ADB/W B/GoN	This may be done under on going CDMP
G1-040	Adopt measures to prevent frequent turnover of officials trained and involved in mainstream disaster management.		PM's Office	MoFDM/ Mo Establishment/ DMB	-	0.5	UNDP/ADB/W B/GoN	
G1-041	Consider the option of distributing		24	MoFDM/ MoHFP	-		UNDP/ADB/W	Necessary

Code No.	Recommendations	Linkage	Time Frame (month)	Responsible Ministry/Dept/Org.	Human Resource	Fund Million US\$	Probable Dev. Partners	Remarks
	balanced diet as relief goods instead of rice only.						B/GoN	Policy Directives may be issued by MoF&DM
G1-042	Put in place a mechanism for continuous and routine feedback for improvement of forecast and warning.		24	BWDB/DMB/ Disaster Management Committees	FFWC/ Consultants	2	UNDP/ADB/W B/GoN	This may be included in the on going FFWSP/ CDMP
			Stri	uctural Measures				
G1-043	Ensure that all structural interventions follow the National Water Policy and National Water Management Plan		12	WARPO/ Planning Commission	Existing resources	0.5	UNDP/ADB/W B/GoN	
G1-044	Construct high raised multi- purpose flood shelters, (including shelters for cattle and other domestic animals) like the cyclone shelters in the coastal areas. <i>Killa/Halipad/Garveyard</i>	G4-047	3	BPWD/ BWDB/ LGED/ LGIs		10	UNDP/ADB/W B/GoN	
G1-045	Ensure that roads and highways are constructed high enough to be used as a temporary refuge for flood affected people.	G2-035, G3-006	24	Planning Commission/ RHD/ LGED		20	GoB	Policy Guidelines may be issued. Pilot project may be taken up.
G1-046	Develop at least one flood-proof pond (for drinking water and		24	UP/ LGIs		10	UNDP/ADB/ WB/GoN/	

Code No.	Recommendations	Linkage	Time Frame (month)	Responsible Ministry/Dept/Org.	Human Resource	Fund Million US\$	Probable Dev. Partners	Remarks
	cooking) in every village.						UNICEF/JICA/ GoB	
			Non-St	ructural Measure	s			
G1-047	Promote and strengthen indigenous coping mechanisms and survival techniques among the vulnerable people.		36	MoFDM/ DMB		2	UNDP/ADB/W B/GoN	May be included in the CDMP
G1-048	Implement the project titled "Reduction of Risk through Sustainable Livelihood Support" for the most vulnerable people.		36	MoFDM/ DMB/ Planning Commission	Consultants	2	UNDP/ADB /WB/GoN/ DFID/GoB	May be included in the CDMP
G1-049	Update flood forecasting data collection system in terms of intensity, frequency, mode of collection and transmission.		24	BWDB	Outsource to Specialised organisation s	3	UNDP/ADB/ WB/GoN DANIDA	May be included in the on gong project FFWSP
G1-050	Establish Flood Preparedness Programme in line with Cyclone Preparedness Programme, as per a study report sponsored by UNDP.		24	DMB	NGOs/LGIs	2	UNDP/ADB/ WB/GoN/ DFID	CDMP
G1-051	Commission two Meteorological- cum-hydrological Doppler Radars, one in the northeast (Moulvibazar) and other in northwest (Rangpur) for estimating precipitation covering at least 400km of Ganges, Brahamputra and Meghna		24	BMD	Consultants	20	JICA	This is important for forecasting flash flood.

Code No.	Recommendations	Linkage	Time Frame (month)	Responsible Ministry/Dept/Org.	Human Resource	Fund Million US\$	Probable Dev. Partners	Remarks
	River Basins		, ,					
G1-052	Improve weather forecasts and warnings by introducing Numerical Weather Prediction (NWP) System together with networking of the existing different observatories in BMD. Transfer the NWP Model of CFAB to BMD with necessary capacity building.		36	MoD/ BMD/ BWDB/ DAE/ DMB	GaTech, ADPC/ BMD/ BWDB/ IWM/ CEGIS/ DAE/ DMB	5	UNDP/ADB/ WB/GoN/ USAID	USAID funded CFAB project may be extended with resource mobilization for another 5 years
G1-053	Modernize the existing Meteorological Training Institute of BMD with adequate facilities and carry out R&D programmes for upgrading knowledge-base and developing appropriate tools for weather predictions		24	BMD	Consultants	2	UNDP/ADB/ WB/GoN/ USAID	
G1-054	Put in place an operational flood mapping system based on mathematical modeling, remote sensing and GIS techniques.		24	BWDB/ SPARRSO/ WARPO	Consultant IWM/ CEGIS	2	UNDP/ADB/ WB/GoN/ USAID	On going project of CIDA entitled EMIN / USAID FLOOD MAPPING project may be reviewed and redesigned
G1-055	Ensure that warning messages are user-friendly and relevant to the local context. Replicate the people- oriented flood warning	G3-019	24	BWDB/IWM/ CEGIS/ DMB	Consultants	1.5	UNDP/ADB/W B/GoN	This may be included in CDMP/FFWSP

Code No.	Recommendations	Linkage	Time Frame (month)	Responsible Ministry/Dept/Org.	Human Resource	Fund Million US\$	Probable Dev. Partners	Remarks
	dissemination procedure piloted by BWDB through BDPC							
G1-056	Ensure storage of emergency material (food, fodder, etc.) near flood risk areas and installations		12	MoFDM/ DoF/ DMB/Disaster Management Committee		3	UNDP/ADB/W B/GoN	
G1-057	Designate BWDB as the nodal agency to issue flood forecasts by coordinating the efforts of BMD, BWDB, IWM and SPARRSO		12	BWDB/BMD	Existing resources	0.5	UNDP/ADB/W B/GoN	On going project of DANIDA and JICA may be used
G1-058	Up-grade the existing GTS Link of BMD from 2400 bps to 64000 bps.		24	BMD	Consultants	0.5	UNDP/ADB/ WB/GoN	
G1-059	Integrate storm water drainage, sewerage system management and flood prevention in urban areas in the flood prone areas of the country specially for Dhaka Metropolitan City areas.	G4-007	24	DWASA/DCC	Consultants	10	UNDP/ADB/ WB/GoN/SIDA	
G1-060	Prepare Master Plan for proper land use planning for all urban areas, Municipalities and City Corporations.		36	LGI/ MoHPW/, MoLGRDC,DoUP, Municipality, City Corporation	Consultant	3	UNDP/ADB/ WB/GoN	
G1-061	Ensure availability of equipment, material and manpower prior to crisis period through effective contingency plans.		6	MoFDM		5	UNDP/ADB/ WB/GoN/DFID /EU	
G1-062	Put in place a mechanism for continuous training to improve the		6	MoFDM/ DMB/ Disaster	Consultants		UNDP/ADB/ WB/GoN/DFID	CDMP project may be used

Code No.	Recommendations	Linkage	Time Frame (month)	Responsible Ministry/Dept/Org.	Human Resource	Fund Million US\$	Probable Dev. Partners	Remarks
	capacity and skills of all those who are involved in disaster management			Management Committees			/JICA/EU	
			Flo	od Response			1	l
General M	I easures							
G1-063	Establish effective communication with the media so that the extents of damage and government responses are correctly reported.		12	MoI/MoFDM			GoB	
			Struc	ctural Measures				
G1-064	Undertake sinking and repair of high platform tube-wells in all the flood prone areas	G4-037	12	MoLGRDC/ DPHE	Existing resources	1	WB/GoB	
G1-065	Ensure availability of mobile water treatment plants		12	DWASA/CWASA/ DPHE/ NGO	Existing resources	5	JICA/CIDA/ DFID/DANIDA /SIDA	
			Non-S	tructural Measures				
G1-066	Establish an effective system for Damage and Needs Assessment (DNA)		12	MoFDM/ DMB/ Planning Commission	Consultants	2	UNDP/ADB/W B/GoN	
G1-067	Ensure effective coordination among GoB agencies, and between GoB and other agencies		12	PM's office/Cabinet Div.	Existing resources			Necessary instruction may be issued and effective monitoring necessary
G1-068	Monitor flood response activities		12	MoFDM/ DMB/		0.5	UNDP/DFID/	May be

Code No.	Recommendations	Linkage	Time Frame (month)	Responsible Ministry/Dept/Org.	Human Resource	Fund Million US\$	Probable Dev. Partners	Remarks
	at all levels under proper guidelines			BWDB			DANIDA	conducted under CDMP
G1-069	Ensure IT and telecommunication support for the field level offices.		24	MoTelCom/ T & T Board		2	GoB	
	P	ost-Floo	d Recons	struction and R	ehabilitatio	n		
Structura	l Measures							
G1-070	Ensure supply of safe drinking water and sanitation facilities in flood-prone areas.		24	DWASA/ CWASA//DPHE		5	GoB/ADB/WB/ UNICEF	
G1-071	Undertake re-engineering of damaged structures according to changed hydrological/ morphological scenarios.		24	BWDB/ RHD/ LGED/ PWD	Consultants/ Design cell of agencies	2	GoB	
G1-072	Undertake skill development programmes for quick damage assessment and proper rehabilitation measures before the next monsoon.	G1-031, G3-022	12	Planning Commission and all concerned agencies	Consultants	2	UNDP/ADB/ WB/GoN/DFID /CIDA/JICA	
G1-073	Put emphasis on creation of employment and generation of income for the flood affected people.		12	MoFDM/ DoR & R/ NGO Bureau/BB/PKSF/ SDF		2	ADB/WB/GoB/ JICA/CIDA	
			Non S	tructural Measures				
G1-074	Undertake comprehensive		24	MoH&PW/	Existing	20	GoB	
		1						

Code No.	Recommendations	Linkage	Time Frame (month)	Responsible Ministry/Dept/Org.	Human Resource	Fund Million US\$	Probable Dev. Partners	Remarks
	programmes to prevent deaths from starvation, restore homesteads, rehabilitate agriculture, create employment, prevent epidemics, provide nutritional support to pregnant women and children, and bring back life to normalcy.			MoF&DM/DoHS/ All Disaster Management Committees/LGIs/ DoR&R/WHO/ UNICEF	resources			
G1-075	Ensure safety of vulnerable groups (women, children, disabled) during floods.		24	MoFDM/ MoWCA/ LGIs/NGOs		20	UNDP/ADB/ WB/ILD/UNIC EF/WFP	
G1-076	Establish effective GO-NGO coordination for ensuring better flood risk management before, during and after flood disaster.	G4-003, G2-024, G5-024	24	NGO Bureau	Existing resources	2	UNDP/ DFID/ USAID/JICA	May be taken up under CDMP

Working Group 2: Impact of Flood on National Transportation and Mitigation Options

Code	Recommendations	Linkage	Time	Responsible	Human	Fund	Probable	Remarks			
No.			Frame	Ministry/Dept/Org.	Resource	Million	Dev.				
			(month)			US\$	Partners				
	Flood Management and Mitigation										
			Ger	neral Measures							
G2-001	Consider other water-related		6	MoF&P/MoFDM/	Existing			Policy directives			
	natural disasters such as erosion,			MoWR/WARPO/	resources			may be issued			
	flood and cyclone etc in drawing			DMB							
	up the risk mitigation options										

Code No.	Recommendations	Linkage	Time Frame (month)	Responsible Ministry/Dept/Org.	Human Resource	Fund Million US\$	Probable Dev. Partners	Remarks
G2-002	Ensure that planning, implementation and maintenance of roads, highways, railways and cross drainage structures, bridges and flood mitigation embankments, appurtenant structures and water ways are done in an integrated manner with emphasis on unimpeded drainage		12	RHD/BWDB/LGE D/ LGIs/ Planning Commission	Planning cell of agencies			Policy directives may be issued
G2-003	Enhance knowledge base and technological capability of monitoring flood vulnerability and real time management of flood hazards by establishing a cell and appropriate institutional linkages with specialised institutions like BUET, IWFM, IWM and RRI etc.		24	MoF&P/ MoWR/ MoFDM	Existing Resources	0.25	UNDP/ ADB/WB/ GoN/JICA	
G2-004	Consider cyclonic surge flood drainage for designing coastal roads with the provision of cross drainage structures and overtopping		12	BWDB/ RHD/ LGED	Planning cell of agencies			Policy and guidelines formulation
G2-005	For tackling flood and emergency situation, provide the executing agency with authority to procure services through short notice tendering; amend the Public Procurement Regulations (PPR 2003) accordingly.		6	MoF & P/ IMED	Existing resources			Policy and guidelines formulation
G2-006	Develop strong public and private sector institutions through inter-	G2-022	12	MoFDM/ NGO Bureau	Existing resources	1		Institutional Development

Code No.	Recommendations	Linkage	Time Frame (month)	Responsible Ministry/Dept/Org.	Human Resource	Fund Million US\$	Probable Dev. Partners	Remarks
	organization linkages and sharing responsibilities							
G2-007	For better institutional co- ordination, rename Ministry of Communications as Ministry of Surface Transport		12	Cabinet Division				Policy formulation

Code No.	Recommendations	Linkage	Time Frame (month)	Responsible Ministry/Dept/Org.	Human Resource	Fund Million US\$	Probable Dev. Partners	Remarks
			Stru	ctural Measures				
G2-008	Construct flood fuses at predetermined locations on the roads and embankments and operate these on the basis of real time flood forecasting to reduce flood damage		12	BWDB/ RHD/ LGED	Planning & Design cell of Deptt.	30.0		Pilot project may be taken up
G2-009	Metal coastal polder crowns to facilitate rescue and relief operations		6	BWDB/LGED/ RHD	Existing resources	30.0		Policy Directives may be issued
G2-010	Raise railways in flood-prone areas above the Highest Flood Level on a priority basis		6	BR/RHD	Existing resources			Policy Directives
G2-011	Undertake protection of embankments following guidelines in worst affected locations through stabilisation / slope protection measures e.g. Geo-textile and CC blocks; and in less affected locations through plantation /turfing		12	BWDB/LGED/ RHD	Consultants /Planning & Design cell of Deptt.		GoB	Planning and design guidelines may be issued. May be taken up under on- going projects
G2-012	Provide adequate opening in the bridges and drainage structures for quick passage of floodwater.		24	BWDB/LGED/ RHD	Consultants /Design cell of Deptt.	30.0	GoB/ADB/ WB	Guidelines may be issued. MAY be taken up under on- going projects

Code No.	Recommendations	Linkage	Time Frame (month)	Responsible Ministry/Dept/Org.	Human Resource	Fund Million US\$	Probable Dev. Partners	Remarks
			Non-St	ructural Measures	S			
G2-013	Put in place a multi-modal integrated transport policy		24	MoC/ MoSIWT		1.0	UNDP/ WB/ ADB	Policy and Guidelines may be formulated
G2-014	Carry out a comprehensive study including drainage modelling and environmental analysis		36	BWDB/DoE/RHD/ LGED	Existing resources/ IWM/ CEGIS	2.0	WB/ADB/ GoN/CIDA /JICA/ SIDA	
G2-015	Prepare a detailed guideline for assessment of impact of flood on development works in the transportation sector		24	BWDB/ RHD/ LGED	Existing resources	0.1	GoB	Policy and Guidelines may be formulated
G2-016	Prepare assets inventory of each department for risk assessment and risk management		24	MoFP/MoF&DM/ all concerned agencies	Consultants	2.0	GoB/ UNDP/ DFIP/ USAID/ JICA/ CIDA/EU	Development of proper database may be undertaken
G2-017	Extend the present flood forecasting system to cover the transportation network and facilities	G2-055, G3-001	24	BWDB/DMB/MoC /RHD/LGED	Existing resources	1.0	UNDP/WB /ADB/ DANIDA	May be included in an on-going project
G2-018	Monitoring of hydraulic and Morphological conditions of the rivers on which major bridges like Hardinge, LalanShah, Bhairab, Meghna and Rupsha were construced regularly through establishing bridge inspection and flood monitoring unit and having		12	BWDB/RHD/BR/ LGED	Existing resources	2.0	UNDP/WB /ADB/ GoB/ DANIDA	Develop monitoring system and models and maintain the models. May be included in on-going projects of BWDB and WARPO, RHD

Code No.	Recommendations Morphological modelling programme	Linkage	Time Frame (month)	Responsible Ministry/Dept/Org.	Human Resource	Fund Million US\$	Probable Dev. Partners	Remarks
G2-019	Strengthen hydrological data collection network and agency		24	BWDB	Existing resources	2.0	UNDP/WB /ADB/ DANIDA/ GoN	Institutional Study and Capacity Building may be included in an on- going project
G2-020	Formulate a National Policy to protect the waterways and to determine the level of fixed structures (roads, railways).		24	BIWTA/BWDB	Consultants	0.5	UNDP/WB /ADB/GoN /DANIDA	Formulation of Guidelines
G2-021	Redefine navigation headway clearance at different locations		12	BIWTA/BWDB/ LGED/ RHD	Consultants	1.0	GoB	Formulation of Guidelines
G2-022	Develop strong public and private sector institutions through interorganizational linkages and sharing responsibilities.	G2-007		MoC/MoF&DM/ NGO Bureau/LGIs	Existing resources			Institutional Development
	1		Flood	l Preparedness				
			Ger	neral Measures				
G2-023	Preserve buffer stock of construction materials and bailey bridges to face any emergency		36	RHD/LGED	Existing resources	30.0	UNDP/WB /ADB/GoN /DANIDA	
G2-024	Strengthen coordination among RHD, LGED, BR and other relevant agencies	G1-076, G5-026		RHD/ LGED/ BR etc	Existing resources			Directives may be issued

Code No.	Recommendations	Linkage	Time Frame	Responsible Ministry/Dept/Org.	Human Resource	Fund Million	Probable Dev.	Remarks
			(month)	Timisary, 2 spa sig.	1100001100	US\$	Partners	
G2-025	Ensure that BRTA acts as regulatory body; if necessary privatise fitness and registration process		12	MoC/ BRTA	consultant	1.0		Institutional Study
G2-026	Construct bus and launch terminals in such a way that these may be used as flood shelters		24	RHD/LGED	Consultants	0.25	UNDP/WB /ADB/GoB	Guide lines for design of terminal
G2-027	Make more allocations for the shipping sector in order to have a proper maintenance programme for river dredging; procure more dredgers		36	BIWTA/BWDB			UNDP/WB /ADB/ GoB	
G2-028	Give the responsibility of dredging/ re-excavating/digging rural internal navigation channels at local level (included in the master plan) to LGED/BWDB		24	BWDB/LGED/ LGIs/ Peoples' participation	Existing resources		GoB	Directives may be issued
G2-029	Ensure private sector participation in route maintenance; ensure total leasing of dredging and route operation		36	BIWTA/BWDB/ LGED	Existing resources	1.0	GoB/NGOs	May be studied and pilot project may be taken up
G2-030	Ensure improvement of drainage system and regular maintenance in each city/town		36	MoLGRD/ DWASA/CWASA/ City Corporation/ Municipalities	Consultants	10.0	UNDP/WB /ADB/ JICA	New project may be formulated and may be incorporated in on-going projects.

Code No.	Recommendations	Linkage	Time Frame (month)	Responsible Ministry/Dept/Org.	Human Resource	Fund Million US\$	Probable Dev. Partners	Remarks
			Stri	ıctural Measures				
G2-031	Ensure slope protection of approach roads to bridges / culverts using measures such as CC Blocks, geo-textile, mattress gabion and for flood embankment by growing turfs like vetiver (Kashful)		12	BWDB/ LGED/ RHD/RRI/IWFM	Consultants / Research	10	UNDP/WB /ADB/ JICA/GoN	Research programme
G2-032	Provide causeways (Irish crossing) in roads in the flash flood areas		24	RHD/LGED	Consultants	2.0	UNDP/WB /ADB	Pilot Study may be taken up
G2-033	Remove obstructions from and stop encroachments in waterways near bridges; promulgate necessary regulations	G2-051, G4-032	36	MoL/District Admn/ BIWTA/ BWDB/ RHD/LGED	Existing resources	0.1		Policy guidelines should be formulated and implementation of existing laws
G2-034	For National and Regional Highways, provide asphalt concrete pavement with hard shoulders		12	RHD	Existing resources	5.0		Pilot Project may be taken up
G2-035	Upgrade at least one road to above the flood level in each union with adequate cross-drainage provisions	G1-045	36	RHD/LGED	Existing resources	5.0	UNDP/ ADB/WB	Pilot project may be undertaken
G2-036	Provide flood overflow system along submersible roads		24	MoC/MoLGRD/ LGED/ RHD/	Consultants	10.0	GoB	Pilot Project may be taken up
G2-037	For flood free roads, adopt adequate flood flow openings to		24	RHD/LGED/ BWDB/Research	Consultants	2.0	GoB/ GoN	Formulation of Design standards

Code No.	Recommendations	Linkage	Time Frame (month)	Responsible Ministry/Dept/Org.	Human Resource	Fund Million US\$	Probable Dev. Partners	Remarks
	ensure unimpeded drainage		(IIIOIIII)	Organiasation		<u> </u>	Farmers	and guidelines
G2-038	Implement flood shelters/flood refuge along with road and embankment construction		24	RHD/ LGED/BWDB	Consultants	20.0	WB/ADB/ GoB/JICA/ DFID	Pilot Project may be taken up identifying vulnerable points on priority basis
G2-039	Before and during implementation of dredging, carry out impact study for adverse impact on the river regime		24	BIWTA/BWDB	Consultants	1	GoB/GoN/ JICA	Action research
G2-040	Modernise and improve existing major river port terminals and also construct new ones as required		36	BIWTA/BWDB/ LGED	Consultants /Contractor	15	UNDP/Go N/WB/AD B	Study and implementation
G2-041	Encourage and implement river loop cuts; ensure proper study of impacts of loop cuts on other areas and study their long-term sustainability through morphological modelling studies		36	BWDB/BIWTA	Consultants /Contractos	20	UNDP/Go N/WB/AD B	Study and implementation
G2-042	Undertake Gorai and Kalni- Kushiyara dredging		36	BWDB	Existing resources and consultants	50	WB/ADB/ CIDA	Renewal of project
G2-043	Unplanned infrastructure quite often deteriorates siltation condition; undertake measures to prevent siltation; carry out strategic dredging to prevent siltation of navigation routes		36	BWDB/ RRI/BIWTA	Consultants /Research	5	UNDP/Go N/WB/AD B	Action Research and Study

Code No.	Recommendations	Linkage	Time Frame (month)	Responsible Ministry/Dept/Org.	Human Resource	Fund Million US\$	Probable Dev. Partners	Remarks
G2-044	Preserve natural drainage around all airports (Nikunja created obstacle to ZIA drainage)		36	MoL/DWASA/ Dhaka Dist. Admn/ RAJUK	Existing resources	2	GoB	
G2-045	Keep Tejgaon airport flood free and operational along with its surroundings for emergency relief operations; remove unauthorised/ high-rise buildings in adjacent areas.		36	MoCA/MoL/ RAJUK/ CAAB				Policy directives to be issued
G2-046	Construct flood embankments around all the flood-prone airports of the country or raise the existing Air ports above 100 years Frequency Flood Level; carry out appropriate drainage impact studies		24	MoCA/ CAAB/ BWDB		15	GoB	Policy directives required
G2-047	Complete Patenga Coastal Embankment		36	BWDB	Existing resources	15	ADB/WB/ GoB	
G2-048	Upgrade, improve and maintain Cox's Bazar Airport for disaster management operations		36	MoCA/CAAB		5	GoB/JBIC	
G2-049	Implement Dhaka Integrated Flood Embankment (Eastern By- Pass) project as a priority project		48	BWDB/RHD/ DWASA/ RAJUK/ DCC	Consultants	400	GoB/ADB/ WB/JBIC	
G2-050	Re-excavate existing drainage canals – especially khals in and	G1-014, G4-045	36	BWDB/BIWTA/ DWASA	Existing resources	10	WB/GoB/ ADB/JBIC/	

Code No.	Recommendations	Linkage	Time Frame (month)	Responsible Ministry/Dept/Org.	Human Resource	Fund Million US\$	Probable Dev. Partners	Remarks
	around Dhaka city.						JICA	
G2-051	Remove encroachments /constrictions of natural drainage	G2-033, G4-032	24	MoL/All Agencies	Existing resources	2	GoB	Enforcement of existing Law
G2-052	Protect important cities and towns from flood and drainage congestion	G1-016, G2-049	24	MoLGRDC/ MoWR/BWDB/ City Corporation/ Municipalities	Consultants		WB/ ADB/GoB	
G2-053	Resuscitate drainage canal system within the cities/towns for removing drainage congestion and for navigation, if possible		24	DWASA/ City Corporation/ Municipalities	Consultants	30.0	ADB/WB/ GoN/ DANIDA	An early assessment all over the country may be undertaken
			Struc	ctural Measures				
G2-054	Ensure that JMBA, RHD and Railway put in place flood monitoring cells and use JMBA morphological study experience		12	RHD/JMBA/BR/ BWDB	Consultants	0.1	DANIDA/ GoB	FFWC may be provide necessary help
G2-055	Monitor regularly the hydraulic and morphological conditions of rivers on which major bridges like Paksey, Bhairab, Meghna and Rupsha were constructed through establishing bridge inspection and flood monitoring unit and having a Morphological modelling programme	G3-001	12	RHD/JMBA/BR/ BWDB	Consultants	2	GoB	Concerned organizations may develop monitoring model with the assistance of IWM and CEGIS

Code No.	Recommendations	Linkage	Time Frame (month)	Responsible Ministry/Dept/Org.	Human Resource	Fund Million US\$	Probable Dev. Partners	Remarks
G2-056	Enact regulations/legislations to regulate plying of all types of vehicles over submerged roads		12	MoC/MoLGRD	Consultants	0.1		Policy directives may be issued
G2-057	Include appropriate provisions in PCPs for hydraulic, morphological and engineering investigations and studies		12	MoFP/ Planning Commission				Policy guidelines and Implementation
G2-058	Check plying of overloaded vehicles through strong regulations		12	MoC/ BRTA/ RHD/ LGED				Necessary rules may be adopted and public awareness to be created
G2-059	Regularly undertake pre-flood inspection and preventive repairs.		12	All Agencies				Necessary instruction may be used and monitored
G2-060	Carry out comprehensive river morphology study for determining problems during the deterioration of navigability due to siltation		24	BWDB/ BIWTA	Consultants	2	UNDP/AD B/WB	
G2-061	Monitor and select channel routes in big rivers through appropriate hydraulic study		24	BIWTA/BWDB/ RRI	Consultants	2	UNDP/AD B/WB	Action Research may be undertaken
G2-062	Develop a strategic master plan for navigability improvement through dredging programmes		36	BIWTA/BWDB/ RRI	Consultants	2	UNDP/AD B/WB	
G2-063	Reclassify waterways and redistribute responsibilities amongst organisations such as		24	MoPSIWT/ MoWR/IWTA	Consultants	1	UNDP/AD B/WB	Study and recommendation

Code No.	Recommendations	Linkage	Time Frame (month)	Responsible Ministry/Dept/Org.	Human Resource	Fund Million US\$	Probable Dev. Partners	Remarks
	BWDB, IWTA, LGED, etc							
G2-064	Enact regulations for private dredging and provide authority to appropriate body to take punitive measures		24	BIWTA/ MoL/ Dist admn	Consultants	0.50		Policy Guidelines to be prepared
G2-065	Modernise registrations and regulations mechanised boats		24	MoSIWT/				Necessary Act may be promulgated and rules may be framed
G2-066	Enhance cargo handling capacity of the international airports for efficient handling of relief goods		24	MoCA/ CAAB		10.0	GoB	
G2-067	Allow Civil Aviation Authority to handle relief cargo flights with information to Foreign Ministry and PMO (Armed Forces Division)		6	MoCA/ CAAB		0.1		Necessary rule may be framed
G2-068	Operation of drainage system based on drainage models for Dhaka City and Realtime forecasting on drainage congestion and Urban flooding		24	DWASA		2	UNDP/WB /ADB/ DANIDA	
			Fl	ood Response				
General M	Teasures							
G2-069	During flood emergencies, delegate administrative and financial power to field officers for quick protection and restoration works		12	MoF&P/ IMED				Review of existing delegation of financial & administrative powers

Code	Recommendations	Linkage	Time	Responsible	Human	Fund	Probable	Remarks		
No.			Frame	Ministry/Dept/Org.	Resource	Million	Dev.			
			(month)			US\$	Partners			
Non Structural Measures										
G2-070	Bring small air-crafts belonging to private sector into the relief net		12	MoCA/CAAB				Necessary Act may be promulgated and rules may be framed		

Matrix for Implementation of the Recommendation of National Workshop on Flood Risk and Damage Reduction in Bangladesh

Working Group 3: Impact of Flood on Agriculture, Livestock, Fisheries & Industries Sector and Mitigation Options

Code No.	Recommendations	Linkage	Time Frame (month)	Responsible Ministry/Dept/Org.	Human Resource	Fund Million US\$	Probable Dev. Partners	Remarks				
	Flood Preparedness											
			Ger	neral Measures								
G3-001	Continuously monitor major infrastructure, e.g., Jamuna Bridge, to detect adverse effects on erosion and take remedial measures	G2-054	12	MoWR/ MoC/BWDB/ RHD/ JMBA/ RRI			GoB	Necessary assistance may be obtained from IWM & CEGIS				
G3-002	Facilitate additional investment for flood proofing construction through appropriate credit facilities and construction codes as appropriate; also for build-up of strategic reserve	G3-027	12	MoFP/MoFDM/ HBFC/Banks/ MoH & PW				Necessary regulations may be issued.				
G3-003	Facilitate local government & community involvement in flood preparedness activities through a participatory process		12	MoFDM/DMB/ NGO Bureau	Consultant	1.0	DFID/SID A/UNDP/C IDA	May be undertaken under CDMP				

Code No.	Recommendations	Linkage	Time Frame	Responsible Ministry/Dept/Org.	Human Resource	Fund Million	Probable Dev.	Remarks
			(month)			US\$	Partners	
			Stı	ructural Measures				
G3-004	Raise mud-built platforms, perimeter of ponds, extra floors in schools (in old and new ones as appropriate) & factory buildings as shelters for livestock, poultry, machineries, inventories, etc. Take extra care for saline zone industries in order to minimise corrosive action of saline water.		6	MoFP/MoFDM/ MoLGDRC/ LGIs/ DMB/ Disater Management Committees/ LGED	Consultant	5.0	UNDP/ DFID/ CIDA/ USAID/ JICA	Policy guidelines may be issued. Pilot project may be taken up.
G3-005	Use nets, cages and bamboo-made 'bana's to prevent fish migration		6	DoF				Awarness on to be built among all the stakeholders
G3-006	Construct roads higher than the flood level	G1-045, G2-035	12	RHD/LGED	Consultant	1.0	UNDP/WB/ ADB	Policy directives to be issued
G3-007	Make roads, embankments & similar infrastructures environment-friendly in general, and fish-friendly in particular, through appropriate fish adequate appurtenant structures		12	BWDB/RHD/ LGED	Consultant	0.5	UNDP/WB/ ADB/CFDA	Necessary guidelines to be prepared and circulated
G3-008	Use concrete blocks of sand and cement to lower construction costs, minimise sand carpeting and keep rivers more navigable		12	BIWTA/BWDB/ RRI		0.25	GoB	Application Research
G3-009	Plant suitable tree species for		3	MoFE			GoB	Policy directives to

Code No.	Recommendations	Linkage	Time Frame (month)	Responsible Ministry/Dept/Org.	Human Resource	Fund Million US\$	Probable Dev. Partners	Remarks
	preventing soil erosion along roads and embankments							be issued
G3-010	Plant fodder trees to provide fodder and also fuel in times of emergency		3	MoFE				Policy directives to be issued
			Non	Structural Measures				
G3-011	Ensure supply of strategic inputs such as feed and drugs for livestock, seed and seedlings for crops. Towards this end, build strategic reserves of feed, medicines & seeds and maintain these at various admin. levels by DAE, DLS, respective associations, etc.		12	MoFDM/ DMB Disaster Management Committee			UNDP/ DFID/ JICA/ CIDA	SOD may be updated under CDMP
G3-012	Undertake R&D on shorter crop cycles, problems of sand carpeting and suitable crop varieties		24	DAE/ BRRI/ BARC	BRRI/ BARC	1.5	GoB/USAID/ CIDA	Application Research
G3-013	Regulate feed and veterinary drugs market in times of floods		3	MoFDM/ MoFLS/ DMB/ DLS				May be included in the SOD
G3-014	Ensure emergency vaccination programmes through mobilisation of veterinary teams		3	MoFDM/ MoFLS/ DMB/ DLS				May be included in the SOD
G3-015	Facilitate communication in times of floods, provide for several			MoFDM/ DMB/ Dist Admn.				May be incorporated in SOD

Code No.	Recommendations	Linkage	Time Frame (month)	Responsible Ministry/Dept/Org.	Human Resource	Fund Million US\$	Probable Dev. Partners	Remarks
	mechanised boats at an appropriate admin. level (village/union)							
G3-016	Ensure gender dimensions in production activities and flood proofing	G1-032	12	MoWCA/ /MoFDM	Consultant	1.0	DFID/USAID /CIDA/ UNDP	May be included in the CDMP
G3-017	Facilitate land zoning for settlement purposes, resettlement of distressed people, specific production activities, such as dairy farming through appropriate laws, rules and procedures, as necessary	G1-020	24	MoL/BWDB/SoB/ SRI/SPARRSO/ LGIs/LGED	Consultant	2.0	DFID/USAID /ADB/WB/U NDP	
G3-018	Institute more dependable & flexible Early Warning System (EWS) by incorporating as many relevant factors as possible		6	BWDB/ BMD/ DMB/DAE	Consultant	1.0	DFID/USAID /ADB/WB/U NDP	May be undertaken under CDMP on pilot basis
G3-019	Disseminate flood forecast and warning messages in simple and easy language through all national and regional level media	G1-055	12	MoF&DM/BWDB/ Disaster Management Committees		0.5	DFID//ADB	May be undertaken under CDMP, FFWSP & EMIN
G3-020	Ensure that flood early warning is as much region & location specific as possible	G1-055	12	BWDB/BMD/DAE /DMB	ADPC, IWM, CEGIS	0.5	DFID/USAID /ADB/WB/U NDP	May be undertaken under CDMP, FFWSP & EMIN
G3-021	Involve local government in dissemination of early warning	G1-055		MoLGRD/CDMP/ All agencies				May be undertaken under CDMP & updating of SOD

Code No.	Recommendations	Linkage	Time Frame (month)	Responsible Ministry/Dept/Org.	Human Resource	Fund Million US\$	Probable Dev. Partners	Remarks
	I	Post-Floo	(/	struction and F	Rehabilitat		Turtions	
NT G								
G3-022	Damage assessment is often inaccurate. For rehabilitation purpose, estimate asset loss properly through independent, properly trained assessors, transparent book keeping and validation through sample surveys	G1-028, G1-072	24	MoFP/ MoFDM/ DMB	Consultant	2.0	UNDP/WB/A DB/DFID	Separate study may be undertaken to establish methodology & testing. Finally it may be included in the SOD
G3-023	Take into account both positive and negative effects of flood during damage assessment			MoFP/Planning Commisssion/ BIDS/BARC/ WARPO	Research	2.0		Separate study may be undertaken to establish methodology & testing. Finally it may be included in the SOD
G3-024	Identify the most severely affected - by and large the poor, weak and marginal group. Ensure that they are the main focus of rehabilitation		12	MoFDM/ MoLGDRC/ LGIs/ UPs	Consultant/ NGO	5.0	UNDP/DFID/ USAID/ CIDA/ JICA	Village wise database may be prepared
G3-025	Ensure methodological improvement in assessing damages to the poor, as benchmarking makes all the difference	G1-072	12	MoFDM/ DMB/ All agencies				A database may be prepared
G3-026	Facilitate risk insurance for various sectors. Make settlement of insurance claims easier		12	MoFDM/ MoFP/ BB				Necessary law may be enacted & rules may be framed

Code No.	Recommendations	Linkage	Time Frame (month)	Responsible Ministry/Dept/Org.	Human Resource	Fund Million US\$	Probable Dev. Partners	Remarks
G3-027	Provide credit, if necessary, on easy terms. Use refinancing and rescheduling facilities as necessary. If needed, provide appropriate legal cover		12	MoFP/ BB/ PKSP/ SDF/NOGs				Appropriate regulations need to be prepared
G3-028	Underwrite provisions for consumption loans in credit operations of financial institutions, if necessary.			MoFP/ BB				Necessary law and rules may be promulgated
G3-029	Create Risk Management Fund in revenue budgets of relevant ministries, with stringent conditions of utilisation during disaster emergencies.		12	MoFP/ MoFDM			GoB	Necessary act & rules may promulgated
G3-030	Create enabling conditions for voluntary fund creation by the community for use only during the emergency		24	MoFDM/ PKSF/ MoLGRDC/ NGO/ UPs / Gram Sarkar/ SDF			UNDP/ WB/ ADB/ DFID/ JICA	Initially Pilot project may be under taken
G3-031	No recommendations but questions were raised on how beneficiaries of help/grants/support may pay back to community once production resumes; could be no retrenchment promise by industrialists for a year or farmers paying back seeds or its value in future. Some of this can be part of a community emergency		24	MoFP/ MoFDM/ MoI/ BB/ Banks				Initially Pilot project may be under taken in the most vulnerable groups, e,g marginal farmers, Hand looms owner, small & medium Businessmen

Code No.	Recommendations	Linkage	Time Frame (month)	Responsible Ministry/Dept/Org.	Human Resource	Fund Million US\$	Probable Dev. Partners	Remarks
	fund that will lessen need for immediate help from Govt during future crises							
G3-032	Facilitate IGAs and micro credit after flood. If necessary, use central zakat funds as well as encourage individuals to contribute to Voluntary Community Fund		12	MoFP/BB				Policy guidelines required
G3-033	Lack of coordination is a major impediment. To overcome this, each year within a specific date, inform Local Governments of all public interventions including their budgets under their geographical jurisdiction for scrutinising overlapping, removing, lack of coordination and finalising through their vetting. Build local government capacity in this regard.		12	MoLGRDC/ LGIs/ Gram Sarkars				Pilot project may be undertaken
G3-034	Most policies do not include disaster risk reduction provisions. Revise and make these consistent with one another. Revise PoAs also accordingly. Provide legal cover for these major changes as soon as possible.		12	MoFP/ Planning Commission				Policy guidelines to be issued

Code	Recommendations	Linkage	Time	Responsible	Human	Fund	Probable	Remarks
No.			Frame	Ministry/Dept/Org.	Resource	Million	Dev.	
			(month)			US\$	Partners	
G3-035	Delineate administrative			MoFDM/ MOI/				Policy directives to
	responsibility for crops outside the			MOA/LGIs				be issued
	purview of MoA, and industries							
	outside MoI during emergencies							

Matrix for Implementation of the Recommendation of National Workshop on Flood Risk and Damage Reduction in Bangladesh

Working Group 4: Impact of Flood on Housing, Urban Planning, Utilities (Water Supply, Sanitation) & Environment and Mitigation Options

Code No.	Recommendations	Linkage	Time Frame	Responsible Ministry/Dept/Org.	Resource	Fund Million	Probable Dev.	Remarks
		Flo	(month) od Mana	gement and Mi	l tigation	US\$	Partners	
		110						
			Ge	neral Measures				
G4-001	Update Water Supply and Sanitation Policy 1998 through incorporation of disaster management issues		12	MoLGRDC	Consultant	0.25	DANIDA	Policy guidelines to be revised under Sector Development Framework Study
G4-002	Ensure integrated planning	G1-002	12	MoFP/Planning Commission				Concerned Agencies/ Department can implement it.
G4-003	Ensure coordination among the concerned agencies for better preparedness and management of floods in the urban areas		6	MoLGRDC/DCC/ DWASA/RAJUK/ Municipalities				SOD must include Urban Disaster Management issue
G4-004	Ensure that only one organization has the authority & responsibility for developing & maintaining the drainage system of Dhaka and		6	MoLGRDC/ DWASA/DCC				Policy decision & guidelines required

Code No.	Recommendations	Linkage	Time Frame (month)	Responsible Ministry/Dept/Org.	Resource	Fund Million US\$	Probable Dev. Partners	Remarks
	other metropolitan cities.							
G4-005	Besides capital investment, ensure non-capital intensive measures		12	MoLGRDC/ DWASA/ MoFCDM			GoB	Policy guideline required
G4-006	Ensure comprehensive master plan for disaster management for all urban areas, including Dhaka city		24	MoLGRDC/ DWASA/DCC/ Municipalities/ City Corporations	Consultants	2.0	WB/UNDP /ADB/SID A/DFID/ JICA	SOD may be revised and updated
G4-007	Update and integrate the Dhaka city sewerage master plan & drainage master plan	G1-059	12	MoLGRD/ DWASA	Consultants	2.0	WB/ADB/ SIDA/ JICA/JBIC	Study may be undertaken
G4-008	Foster close cooperation between Bangladesh and upper riparian countries, such as India and Nepal	G1-088	12	MoFA/MoWR			GoB	
G4-009	Seek international cooperation for mitigation of adverse impact due to global climate change		12	MoFE/MoWR/ MoFA/DoE/ WARPO			GoB	Concerned Agencies need to take initiatives
G4-010	Ensure that EIA for industries take flood into consideration and are reviewed by an independent committee		12	MoI/ MoWR/Planning Commission/BB	Consultants	1.5	WB/UNDP /ADB/DFI D	Necessary rules may prepared
G4-011	Strengthen DOE		12	MoFE/DoE	Consultants	2.0		Institutional Development and Capacity Building

Code No.	Recommendations	Linkage	Time Frame (month)	Responsible Ministry/Dept/Org.	Resource	Fund Million US\$	Probable Dev. Partners	Remarks are required
G4-012	Seek increasing assistance from Global Environment Facility (GEF) on climate change mitigation and adaptation measures		12	MoFA/MoFE/ DoE				Concern Agencies need to take initiatives
G4-013	Conduct a study in order to examine co-relation between recent floods and climate change		24	MoWR/ BMD/BWDB /WARPO	CEGIS, IWM	0.5	UNDP/US AID/ADB/ EU	
G4-014	Conduct a full-scale Environmental Impact Assessment (EIA) of the 2004 floods with suggested recommendations in order to overcome difficulties		12	MoWR/ MoFE/BWDB/ BMD/ WARPO /DoE	CEGIS and other NGO's	1.0	UNDP/US AID/ADB/ EU	
G4-015	Undertake necessary preparatory work in order to enlist in the agenda of the up-coming climate change related meetings, issues related to "environmental refugees" due to climate change and relaxation of immigration laws of the developed countries to accommodate the refugees		12	MoFA/MoFE/ MoWR/BMD				Necessary instruction to be issued

Code No.	Recommendations	Linkage	Time Frame (month)	Responsible Ministry/Dept/Org.	Resource	Fund Million US\$	Probable Dev. Partners	Remarks
G4-016	Revisit the existing laws and regulations and frame new laws in order to prohibit actions causing climate change							Environmental Protection Act and Rules need to be updated
G4-017	Undertake studies on sector- specific vulnerability and adaptation to climate change and mitigation measures		6	MoFE/DoE/ MoFDM/DMB/ BMD/MoWR/ BWDB/WARPO				Necessary instruction need to be issued
G4-018	Implement development projects aimed at promotion of alternate and renewable sources of energy		12	МоЕ	Research Organization	2.0	WB/UNDP /ADB/EU/ FAO	Action Research may be undertaken
G4-019	Establish coordination among all sectoral agencies on climate change related issues		6	MoFE/DoE/ Concerned agencies				Necessary instruction may be issued
G4-020	Accelerate activities of the Designated National Authority (DNA) and develop projects under Clean Development Mechanism (CDM)		12	MoFE/DoE Planning Commission	Consultant	1.0	UNDP/WB /ADB/EU/ JICA/JBIC	Necessary instruction should be issued
G4-021	Raise the most vulnerable nursery sites through earth filling		6	All Concerned agency/ LGI's				Appropriate guidelines may be issued

Code No.	Recommendations	Linkage	Time Frame (month)	Responsible Ministry/Dept/Org.	Resource	Fund Million US\$	Probable Dev. Partners	Remarks
G4-022	Monitor NGO activities			NGO Bureau				
G4-023	Ensure decentralization of urbanization and proper urban planning for rural townships/Growth Centres			MoHPW/DUP/ MoLGRDC/LGIs				Law & Necessary regulation may promulgated
G4-024	Stop indiscriminate habitat building in the Flood Plains, e.g. in villages. Immediately start planned village programme and regulate rural housing & settlement activities		24	MoLGRDC/LGIs/ LGED/ MoH&PW/ DoUP		10	UNDP/WB /ADB/ JICA/JBIC	Initiate pilot project in the most flood- prone areas to build clustered housing
			Floo	d Preparedness				
			Ge	eneral Measures				
G4-025	Consider alternative sources of drinking water including rain water harvesting and reserve ponds with raised embankment			DWASA/CWASA/ DPHE/ Other agency	Consultants	2.0	WB/UNDP /ADB/GoN /JICA/ DANIDA	Pilot project may be taken up
G4-026	Stop box culvert construction			MoLGRD/ DWASA/DCC				Policy guideline required
G4-027	Make provision for waste water			MoI/ MoFE/DoE/				Necessary rules

Code No.	Recommendations	Linkage	Time Frame (month)	Responsible Ministry/Dept/Org.	Resource	Fund Million US\$	Probable Dev. Partners	Remarks
	treatment plant compulsory for industries		,	DWASA/CWASA/ City Corporations				should be implemented
G4-028	Establish new nurseries at heights above the maximum flood level	G4-021		MoA/MoFE/DAE/ DoF				Necessary Guidelines should be issued
G4-029	Raise more flood-resistant species in the nurseries of flood-prone areas. Similarly, plant more flood-resistant and comparatively taller species in such areas			MoA/DAE	Agriculture Research Organization		GoB/CIDA /JICA/ USAID/ FAO	Action Research may be initiated
G4-030	Construct floating nurseries		12	MoE&F/DoE/DoF		0.5	GoB/FAO/ JICA	
G4-031	Take up more coastal green belt programmes		24	MoE&F/DoE/DoF/ BWDB/LGED			EU/WB/ ADB	Necessary rules may be framed & implemented
G4-032	Make flood (disaster) risk mitigation through land use planning an integral part of land use planning process		24	MoL/SoB/SRI/ MoLGRDC/LGIs/ LGED				Necessary guidelines may be formulated
G4-033	Protect rivers from encroachment	G2-033, G2-051		MoWR/BWDB				Approporiate act & regulations may be promulgated
G4-034	Impose restriction on further industrialization in and around Metro Dhaka			MoI/MoL/DoE/BB				Policy guidelines needed
G4-035	Review and update DMDP plan (structure plan and urban area		36	MoHPW/RAJUK/ DCC/DWASA	Consultants	2.0	UNDP/WB /ADB	May be considered during ongoing

Code No.	Recommendations	Linkage	Time Frame (month)	Responsible Ministry/Dept/Org.	Resource	Fund Million US\$	Probable Dev. Partners	Remarks
	plan)		, ,					activities of detailed area plan
G4-036	Ensure institutional reform and adequate manpower to enhance the capacity of RAJUK		24	MoHPW/RAJUK	Consultants	1.0	Capacity building	Institutional Development and Capacity building programme needed
			Stı	uctural Measures				
G4-037	Develop appropriate technology with local adaptation for raising tube wells and take due note of indigenous knowledge		12	MoLGRDC/DPHE /LGED			GoB	Guidelines may be issued
G4-038	Install at least 2 tube wells in each flood-prone village with raised platforms at feasible strategic location (growth center, educational institute).		24	DPHE/LGED		0.50	ADB/WB/ UNICEF	Instructions may be issued
G4-039	Immediately construct a sewerage treatment plant to make the Begunbari khal pollution free		36	DWASA/ Planning Commission/ ERD	Consultants/ Contractor	150	ADB/WB/ SIDA	This project may be undertaken as a fast track project

Code No.	Recommendations	Linkage	Time Frame (month)	Responsible Ministry/Dept/Org.	Resource	Fund Million US\$	Probable Dev. Partners	Remarks
G4-040	Keep and maintain the existing wetlands in and around the natural canals as retention ponds		12	DoE/BWDB/DoF/ DWASA/ Planning Commission	Consultants/ Contractor	20	ADB/WB/ GoB	
G4-041	Construct pumping stations on an emergency basis at Rampura & Janapath with sufficient retention pond area. In particular, maintain Hatir Jheel as a retention pond in front of Rampura Regulator		24	MoLGRDC/ DWASA	Consultants/ Contractor	10	ADB/WB	This project may be included in the emergency FDR project
G4-042	Restore and maintain all wet lands		24	DoE/BWDB/DoF/ DWASA				Formulation of Policy needed
G4-043	Ensure EIA for drainage before communication infrastructure development project is undertaken		12	DoE/DWASA/ MoLGRDC/ DCC/LGED/RHD	Consultant	0.25		Formulation of Guidelines required
G4-044	Provide for adequate open space and water bodies in residential area development plans (both private and public)		12	RAJUK/Minicipal Corporations/LGI/ DWASA	Consultant	0.25		Formulation of Appropriate Guidelines
G4-045	Restore all City Canals/Khals/Lakes in Dhaka City		24	DWASA	Consultant/ Contractor	3.0		Activities may be taken up on urgent basis

Code No.	Recommendations	Linkage	Time Frame (month)	Responsible Ministry/Dept/Org.	Resource	Fund Million US\$	Probable Dev. Partners	Remarks
G4-046	Undertake regular dredging of rivers around the Metro Dhaka	G1-014, G2-049	24	BWDB/BIWTA		20	ADB/WB/ GoB	
G4-047	Construct retention ponds by acquiring land and maintain these properly		48	DWASA/ DoE	Consultants/ Contractor	30	ADB/WB/ GoB/ JBIC	Construction on a pilot basis
G4-048	Construct all structures including shelters, schools, health centres above the maximum flood level	G1-046	12	MoEdu/DoEE/ MoHFW/DoHS/ MoHPW/PWD	Consultant	0.25	GoB	Formulation of area specific Guidelines required
G4-049	Update Building Construction Act 1952 with punitive provision for hill cutting. Implement Wetland Act 2000 and Town Improvement Act 1953		12	PWD				Immediate action needed
G4-050	Construct school buildings with vertical expansion in order to ensure optimum use of land		12	PWD/LGED/MoP EDn/MoEDn/ MoH&PW				Formulation of Guidelines
G4-051	Ensure that building construction considers all disasters, including flood, cyclone, storm surge, earthquake and land slide		12	PWD/ all concerned agencies				Formulation of Guidelines

Code No.	Recommendations	Linkage	Time Frame (month)	Responsible Ministry/Dept/Org.	Resource	Fund Million US\$	Probable Dev. Partners	Remarks
G4-052	Explore innovative technologies such as floating construction			PWD/HBRI	Consultants/ Contractor	1.0		Research programme
				ructural Measures			1	,
G4-053	Develop an emergency preparedness plan		12	MoFDM/DMB	Consultant	0.5	UNDP/ DFID/JICA /USAID	May be incorporated in CDMP
G4-054	Increase manpower of DPHE including capacity building		24	МоЕ			GoB	Institutional Development and Capacity Building
G4-055	Build awareness through dissemination of IEC materials on water and sanitation		24	DPHE/DWASA/ CWASA	Consultants	2	UNDP/ UNICEF/ WHO	
G4-056	Strengthen information management system of DPHE to ensure prompt emergency mitigation (e-mail, fax, mobile phone, etc at Upazila level)		24	DPHE	Consultants	5	UNDP/ UNICEF/ WB	May be taken up in the Bangladesh Water Supply Programme of WB
G4-057	Activate Dhaka City Disaster Management Committee		6	MoFDM/ MoLGRDC/ DCC/ DMB		0.1	GoB	Immediate steps should be taken

Code No.	Recommendations	Linkage	Time Frame (month)	Responsible Ministry/Dept/Org.	Resource	Fund Million US\$	Probable Dev. Partners	Remarks
G4-058	Formulate and implement appropriate and comprehensive national land use plan		24	MoL/ MoFP/ Planning Commission	Consultant	2.0	UNDP/ ADB/ WB/ JICA/ SIDA	Immediate action needed
G4-059	Make urban land use planning mandatory		12	MoHPW/ RAJUK/ DUP/ LGRDC/ LGIs			UNDP/ ADB/ WB/ JICA/ SIDA	Enforcement of law necessary
G4-060	Enforce Wetland Act properly. Update the Act in order to minimize legal loop holes.		12	DoFE/ DoE/ an d all concerned agencies			UNDP/ ADB/ WB/ JICA/ SIDA	Enforcement necessary
G4-061	Strengthen legal provisions for land use control		12	MoL/RAJUK/Mun icipalities				Formulation & enforcement of law & regulations
G4-062	Use more local expertise in urban planning and address local situations			MoFP/ MoHPW				Policy Formulation
G4-063	Impose restriction on dense industrialization			MoI/ MoFP/MoFE/ DoE/ BB				Formulation of Guide lines
G4-064	Made adequate provision for open space and water bodies in residential area development plans (both private and public)			City Corporations/Muni cipalities/ RAJUK/ MoFE/ Planning Commission				Immediate action needed

Code No.	Recommendations	Linkage	Time Frame (month)	Responsible Ministry/Dept/Org.	Resource	Fund Million US\$	Probable Dev. Partners	Remarks
G4-065	Prepare an urban area plan for each city and implement the plan			MoHPW/ MoFP/DoUP Planning Commission				Immediate action needed
G4-066	Ensure comprehensive EIA before any flood control structure is implemented			DoE				Implementation of Guidelines needed
G4-067	Streamline update of town plans and monitoring of implementation		36	MoHPW/ DoUP/ MoLGRDC/Munic ipalities	Consultants	5	UNDP/AD B/WB/ JICA/ CIDA	Develop Country wide Master Plan
G4-068	Encourage planned growth of small towns as service centres for the rural areas		24	MoLGRDC/ LGIs/ MoL	Consultants	3	UNDP/ JICA/ WB/ ADB	Promulgation of appropriate Law & Regulation required along with study
G4-069	Promote the idea of compact township in village to reduce indiscriminate & unplanned settlement expansion.		24	MoLGRDC/ LGIs/ MoL	Consultants			Formulation of appropriate law, Regulation needed
G4-070	Legalise the BNBC 1993.			MoHPW/ Cabinet Div.				Necessary Actions may be taken by the Cabinet required
G4-071	Approve and enforce Building Construction Rule 2004			MoHPW/ Cabinet Div.				Necessary action required

Matrix for Implementation of the Recommendation of National Workshop on Flood Risk and Damage Reduction in Bangladesh

Working Group 5: Impact of Flood on Social Services, Law & Order and Mitigation Options

Code	Recommendations	Linkage	Time	Responsible	Human	Fund	Probable	Remarks
No.			Frame	Ministry/Dept/Org.	Resource	Million	Dev.	
			(month)			US\$	Partners	
			Flood	l Preparedness				
			Struc	ctural Measures				
G5-001	Raise the playground of schools above the highest flood level, wherever possible		12	LGED/LGI/ DoEE/ MoEdu	Consultants			Formulation of Guidelines
G5-002	Construct 3/4 storied Cluster Residential Housing above the highest flood level in flood- prone areas having facilities for schooling, health care, market, etc		36	MoHPW/ MoL / MoLGDRC	Consultants / LGIs	30	GoB/ UNDP/WB /ADB/ CIDA	Existing Ashrayan project may be redesigned and some pilot projects may be taken up
			Non-St	ructural Measure	S			
G5-003	Carryout impact assessment study for flood damage		12	DMB/BWDB/LGI	Consultants	2	UNDP/AD B/WB	Immediate action needed
G5-004	Prepare guidelines for disaster damage assessment		24	DMB	Consultants	2	UNDP/AD B/WB	Immediate action needed
G5-005	Undertake vulnerability analysis of different communities, structures, etc		24	MoFDM/DMB	Consultants	2	UNDP/AD B/WB	Immediate action needed
G5-006	Prepare a standing order on roles		24	MoFDM/DMB/Mo	Consultants	0.10	UNDP/AD	Policy formulation

Code No.	Recommendations	Linkage	Time Frame (month)	Responsible Ministry/Dept/Org.	Human Resource	Fund Million US\$	Probable Dev. Partners	Remarks
	and responsibilities of education sector officials/ Management Committee/Governing Body office bearers			Edu			B/WB	and Guidelines
G5-007	Install and maintain an effective information system		24	MoFDM/ DMB/ Disaster Management Committees	Consultants		UNDP/ DFID/ USAID	Development and Maintenance of Information System under CDMP
G5-008	Identify schools to be used as flood shelters		12	Dist Admn/ DMB/MoEdu/MoE	Existing resources	0.1		Formulation of Guidelines
G5-009	Organise training programmes on disaster management for heads of institutions and chairmen of school management committees		12	DMB/ MoEdu	Consultants		UNDP/ DFID/ USAID	May be incorporated in the SOD
G5-010	Update disaster education curriculum		36	MoPEd/ DMB	Consultants	2	UNDP/AD B/WB	May be incorporated in CDMP
G5-011	Include health education in the curriculum	G5-010	36	MoPEd/ MoHFW				May be incorporated in CDMP
G5-012	Develop disaster coping strategies		24	DMB/NGOs	Consultants	1	UNDP/ DFID	May be incorporated in CDMP
G5-013	Create awareness and community participation among the flood-prone people		24	DMB/NGOs	Existing resource	2	UNDP/ DFID/ JICA	May be incorporated in CDMP
			Flo	ood Response			1	ı
				ctural Measures				
G5-014	Construct new health facilities above		36	MoHFW/ PWD		5	UNDP/AD	Implementation on a

Code No.	Recommendations	Linkage	Time Frame	Responsible Ministry/Dept/Org.	Human Resource	Fund Million	Probable Dev.	Remarks
			(month)	J		US\$	Partners	
	the flood levels.		()				B/WB	pilot basis may be initiated
G5-015	Construct innovative latrines to avoid contamination of flood water		36	DPHE/LGED		5	UNDP/AD B/WB	Implementation on a pilot basis may be initiated
			Non-S	tructural Measures				
G5-016	Deploy forces as necessary		24	MoD		0.5		Policy formulation and guidelines
G1-017	Involve the community and local administration at district and upazila level; coordinate at Union Parishad level		24	МоЕ	Existing resource	0.5		Policy formulation and guidelines
G5-018	Introduce community police and employ such police for maintaining law and order		24	MoE	Existing resource/ new recruiment ment	0.5		Policy formulation and guidelines
G5-019	Develop code of ethics for the print and electronic media		12	MoI		0.5		Policy formulation and guidelines
G5-020	Develop guidelines on disaster management for the electronic media	G5-020	12	MoI	Consultants			Policy formulation and guidelines
G5-021	Ensure regular and timely weather forecasting		12	BMD/BWDB	Consultants	1.0	UNDP/Go N/ADB/W B	Necessary instructions may be issued

Code No.	Recommendations	Linkage	Time Frame (month)	Responsible Ministry/Dept/Org.	Human Resource	Fund Million US\$	Probable Dev. Partners	Remarks
G5-022	Ensure positive information and reporting in the newspapers	G5-018	12	MoI/BFUJ/ DUJ/ PIB	PIB	1.0	UNDP/ GoB	Awareness building through training required
G5-023	Highlight vital instructions in the media for people to follow: safety of life, health, hygiene, mother & child care & safety, availability of medicines, snake bite, diseases etc. Publicise crop damages & rehabilitation programme.	G5-020	12	MoI/BFUJ/DUJ		1.0	UNDP/ GoN	Documentary films to be prepared
G5-024	Prepare local contingency plan for flood-prone zones [Components: (a) early warning and quick dissemination of message, (b) evacuation plan, (c) plan for protection of life, community and household resources including live stock, (d) standard guidelines for flood shelters with respect to space per capita, toilet facility for male and female, privacy, cleaning, sanitation, vector control, water supply, facility for medical services and health education, security, special protection for children; (e) food supply plan with respect to cooking, safety, adequacy, balance, age, sex and vulnerability and distribution method, (f) transportation, (g) continuing availability of basic		24	DMB/BMD/BWD B/MoI/LGI/NGOs	Consultants	2	UNDP/ DFID/JICA /UNICEF/ WHO	Immediate actions needed. May be included in SOD

Code No.	Recommendations	Linkage	Time Frame	Responsible Ministry/Dept/Org.	Human Resource	Fund Million US\$	Probable Dev.	Remarks
	services (health, family planning, nutrition), (h) communication and coordination within and between departments and with higher levels, (i) post-flood rehabilitation plan including special credits for women entrepreneurs		(month)			US\$	Partners	
G5-025	Provide adequate fund and administrative authority to district and upazila health managers for emergency purchase, repair or rental through Shastha Sheba Unnayan Committee.		24	MoHFW		5	UNDP/AD B/WB	Policy formulation and provision of fund reserve
G5-026	Improve inter-sectoral coordination among different departments (viz. with customs)	G1-078, G2-023, G4-033	24	MoFDM			GoB	Policy formulation and Institutional Development
G5-027	Provide EPR training to health personnel		24	MoHFW	Consultants	2	UNDP/AD B/WB	Immediate action needed
G5-028	Prepare long-term appropriate and sustainable solutions for water supply, sewerage system and garbage disposal for urban areas		24	DWASA/CWASA/ City Corporations/ Municipalities/	Consultants	5	ADB/WB/ JBIC	Study may be included in the ongoing SDF Study
G5-029	Provide health education covering flood and disaster related health problems.	G5-011		MoHFW/MoPEdu/ MoEdu/MoFDM/D MB				Immediate action needed

Matrix for Implementation of the Recommendation National Workshop on Flood Risk and Damage Reduction in Bangladesh

Working Group 6: Impact of Flood on Economy, Major Infrastructures & Livelihood and Mitigation Options

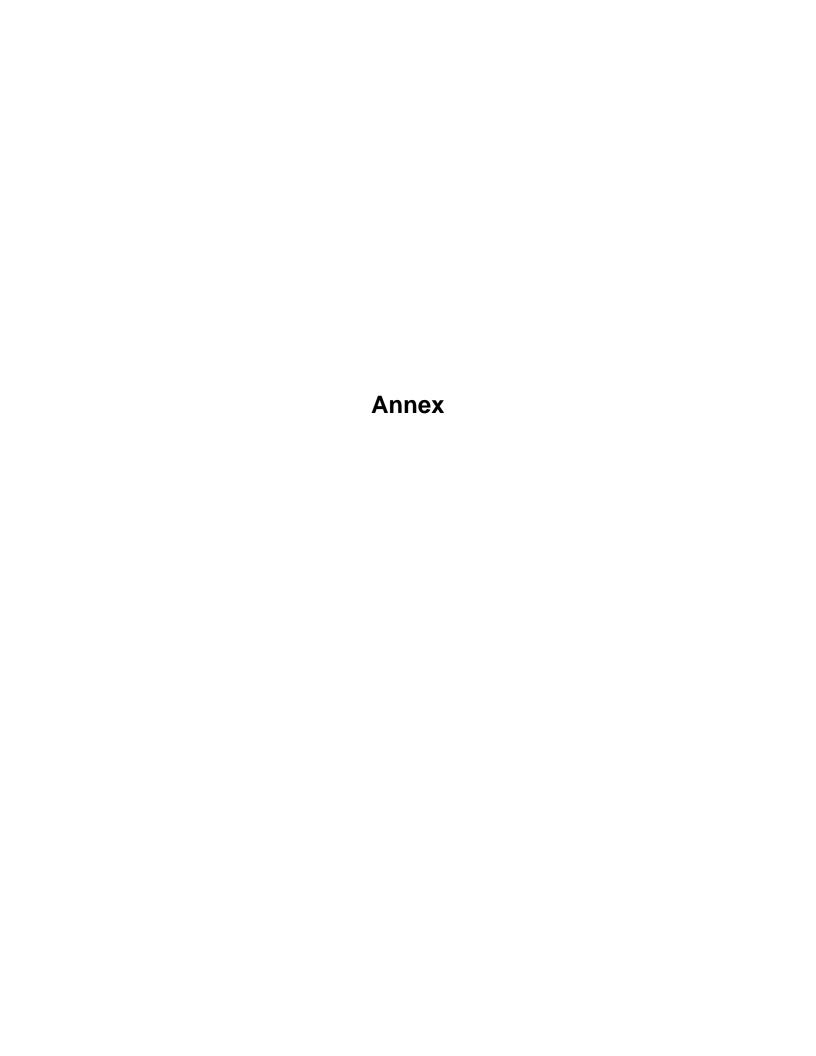
Code	Recommendations	Linkage	Time	Responsible	Resource	Fund	Probable	Remarks
No.			Frame	Ministry/Dept/Org.		Million	Dev.	
			(month)			US\$	Partners	
			Flood	l Preparedness				
General M				1	1			.
G6-001	Examine the existing development policies and reformulate them in the context of recent flood. Ensure that the initiative is taken by the Ministry of Finance & Planning		6	MoF/MoP	Consultant	2	UNDP/WB /ADB	Immediate action needed
G6-002	Make provision for an emergency special fund in the annual budget for disaster management and rehabilitation and reallocate funds from one area to another if this special fund is found inadequate. Also generate additional funds through lottery or any other legal means and invest the unspent amount of this fund to generate additional fund		12	MoF/MoP	Consultant	0.1		May be implemented from the current years' revised budget or next years' budget
G6-003	Ask Planning Commission to follow simplified project processing mechanism in order to help quick assessment and		24	МоР	Consultant	0.50		May be formulated by the Planning Commission

Code No.	Recommendations	Linkage	Time Frame (month)	Responsible Ministry/Dept/Org.	Resource	Fund Million US\$	Probable Dev. Partners	Remarks
	expeditious implementation of disaster rehabilitation activities							
G6-004	Delegate more administrative and financial powers to the local administration and local level officials of different departments through amending the existing Public Procurement Regulation in order to facilitate emergency disaster management and rehabilitation		12	MoE/MoP	Consultant	0.1		IMED may take immediate action
			Struc	ctural Measures				
G6-005	Construct different installations of important utility service e.g.Power, T&T, Gas, Water Supply, etc at an elevation higher than the maximum flood level		24	PDB/T&T/All Agency Planning Commision	Consultant	5	UNDP/AD B/WB	Policy directives may be issued
G6-006	Revise vertical clearance for distribution lines in the flood-prone areas		36	All Agency	Consultant	1	UNDP/AD B/WB	Necessary planning and design guidelines may be fomulated
G6-007	Connect all Upazilas and Growth Centres in the flood prone areas with the district H/Q through digital radio links		36	MoTC	Consultant	10	UNDP/AD B/WB	May be studied on an urgent basis

Code No.	Recommendations	Linkage	Time Frame (month)	Responsible Ministry/Dept/Org.	Resource	Fund Million US\$	Probable Dev. Partners	Remarks
			Non-S	Structural Measures				
G6-008	Develop an appropriate economic policy that incorporates Disaster Risk Management best practices.		36	MoFDM/DMB/ Planning Commission	Consultant/ Research Organisatio	2	UNDP/AD B/WB	Work may be initiated soon
G6-009	Develop in house capacity through BBS for rapid assessment of macroeconomic losses caused by natural disasters. Conduct household income and expenditure survey as frequently as possible.		12	BBS/BIDS Planning Commission/IMED	Consultant/ Research Organisatio ns	5	UNDP/AD B/WB	Work may be initiated soon
G6-010	Involve private sector in the risk analysis & risk reduction studies.		12	MoI/MoComm/BB	Consultant	1.0		Necessary guidelines may be formulated
G6-011	Ensure separate specifications for electrical service connections in the flood-prone areas.		12	PDB/REB/ MoEnergy	Consultant	0.5		Guidelines may be formulated
G6-012	Ensure capacity building for emergency infrastructure e.g. Gas, Power, T&T etc. maintenance work.		12	PDB/T&T/ Titas Gas/DWASA/ CWASA/DESA	Consultant	0.5		May be taken up under CDMP
G6-013	Ask BTTB mobile network to give priority to flood-prone areas.		24	T&T	Consultant	5	GoB	May be given priority
G6-014	Allocate funds for emergency restoration and rehabilitation works at the local administrative level.		24	MoF&P and all concerned Ministries		10		Provision of fund in the budget may be made

Code No.	Recommendations	Linkage	Time Frame (month)	Responsible Ministry/Dept/Org.	Resource	Fund Million US\$	Probable Dev. Partners	Remarks
			Fle	ood Response				
			Non-St	ructural Measures				
G6-015	Build an effective and timely flood warning and flood forecasting system based on modern technology. Ensure dissemination of Early Warning to all stakeholders		12	MoWR/BWDB/D MB/BMD/NGOs/ Disaster Management Committees	,	1.0	DANIDA/ UNDP/ DFID/JICA	May be taken up under CDMP and FFWS
Non-Struc	Pottural Measures	ost- Floo	od Recons	struction and R	ehabilitat	ion	1	
G6-016	Speedily implement rehabilitation projects and ensure transparent use of funds.		24	MoF&P		0.1		Formulation of Guidelines urgently neccessary
G6-017	For facilitating income generation for the rural poor, start rehabilitation in the rural areas immediately.		24	MoF&P/BB/PKSF/ SDF/NGOs/PC	NGOs/ LGIs	5	UNDP/AD B/WB/JIC A/CIDA/W FP/SIDA	Programme approach needed
G6-018	Ensure the availability of adequate critical inputs to farmers such as seeds, fertilizer, agricultural credit, power, diesel and equipments through appropriate institutional mechanism.		24	MoA/DAE/MoI		0.1		Necessary actions needed
G6-019	Re-introduce of KABIKHA and similar types of programmes		24	MoFDM	NGOs	5	WFP/CID A/JICA	Restoration of programme

Code	Recommendations	Linkage	Time	Responsible	Resource	Fund	Probable	Remarks
No.			Frame	Ministry/Dept/Org.		Million	Dev.	
			(month)			US\$	Partners	
	during the post-disaster period.							necessary



Acronyms And Abbreviations

ADB Asian Development Bank

ADPC Asian Disaster Preparedness Centre

BB Bangladesh Bank

BDPC Bangladesh Disaster Preparedness Centre

BGMEA Bangladesh Garment Manufacturers and Exporters Association

BIDS Bangladesh Institute of Development Studies

BIMSTEC Bay of Bengal Initiative for Multi-Sectoral Technical and Economic Cooperation

BIWTA Bangladesh Inland Water Transport Authority
BMD Bangladesh Meteorological Department
BPDB Bangladesh Power Development Board

BR Bangladesh Railways

BRAC Bangladesh Rural Advancement Committee BRTA Bangladesh Road Transport Authority

BSMMU Bangabandhu Sheikh Mujib Medical University
BUET Bangladesh University of Engineering and Technology

BUP Bangladesh Unnayan Parishad

BFUJ Bangladesh Federal Union of Journalist BWDB Bangladesh Water Development Board CAAB Civil Aviation Authority of Bangladesh CDM Clean Development Mechanism

CDMP Comprehensive Disaster Management Programme

CEGIS Center for Environment and Geographical Information System

CFAB Climate Forecast Application in Bangladesh
CIDA Canadian International Development Agency
CWASA Chittagong Water Supply And Sewerage Authority

DEM Digital Elevation Model

DFID Department for International Development

DGoF Director General of Foods
DIA Disaster Impact Assessment
DLS Department of Live Stocks
DMB Disaster Management Bureau

DMDP Dhaka Metropolitan Development Plan

DNA Damage Need Assessment
DoE Department of Environment
DoEdu Department of Education

DoPEdu Department of Primary Education
DAE Department of Agriculture Extension

DCC Dhaka City Corporation
DoF Department of Forest

DOHS Department of Housing and Settlement
DPHE Department of Public Health Engineering

DUJ Dhaka Union of Journalist

DTCB Dhaka Transport Co-ordination Board

DWASA Dhaka Water Supply And Sewerage Authority

EIA Environmental Impact Assessment

EU European Union EWS Early Warning System

FAO Food and Agriculture Organization

FBCCI Federation of Bangladesh Chamber of Commerce and Industry

FCD Flood Control and Drainage

FFWC Flood Forecasting and Warning System

FRS Flood Response System

GaTech Georgia Institute of Technology **GEF** Global Environmental Facility **GIS** Geographical Information System GoB Government of Bangladesh

Global Telecommunication System GTS **HBFC** House Building Finance Corporation **HBRI** Housing and Building Research Institute Information and Communication Technology **ICT** Information, Education and Communication **IEC**

IMED Inspection, Monitoring and Evaluation Department (Planning Commission)

IWM Institute of Water Modelling

Institute of Water and Flood Management **IWFM**

IWT Inland Water Transport

Japan Bank for International Cooperation **JBIC** JICA Japan International Cooperation Agency Jamuna Multi purpose Bridge Authority **JMBA**

JRC Joint Rivers Commission

LGED Local Government Engineering Department

LGI **Local Government Institutions** Ministry of Forest & Environment **MoFE** MoWR Ministry of Water Resources MoA Ministry of Agriculture Ministry of Communication MoC MoCA Ministry of Civil Aviation MoD Ministry of Defence

Ministry of Flood and Disaster Management MoFDM

MoI Ministry of Industries Ministry of Information MoIn Ministry of Primary Education MoPEdu Ministry of Education

Ministry of Establishment MoEst MoS Ministry of Social Welfare MoFA Ministry of Foreign Affairs MoF& P Ministry of Finance & Planning **MoHFW** Ministry of Health and Family Welfare Ministry of Housing & Public Works **MoHPW**

Ministry of Land MoL

MoEdu

MoLGRDC Ministry of Local Government, Rural Development and Co-operative

MoSIWT Ministry of Shipping and Inland Water Transport

Ministry of Telecommunication MoTelcom

MoWCA Ministry of Women and Children Affairs

Non-Government Organization NGO

National Institute for Preventive and Social Medicine **NIPSOM**

NWP National Water Policy PC **Planning Commission**

PMIS Program Management Information System

PKSF Palli Karma Shahavak Foundation

Public Works Department PWD RAJUK Rajdhani Unnayan Kartripakkha **RBO** River Basin Organization **REB** Rural Electrification Board **RHD** Roads and Highways Department

RRI River Research institute

SAARC South Asian Association for Regional Cooperation

SoB Survey of Bangladesh SOD Standing Orders on Disaster

SPARRSO Space Research and Remote Sensing Organization

SRI Soil Research Institute

UNDP United Nations Development Programme
USAID US Agency for International Development
WARPO Water Resources Planning Organization

WB World Bank

Moderators, Working Group Coordinators and Rapporteurs

Rapporteur General: Mr. A.N.H. Akhtar Hossain, PEng, Managing Director, Dhaka WASA & Honorary General Secretary, The Institution of Engineers, Bangladesh

Working Group 1: Flood and Disaster Management and Mitigation Options

Moderators: Mr. Emaduddin Ahmad, PEng, Executive Director, IWM and

Mr. Muhammad Saidur Rahman, Director, BDPC

Working Group Coordinator: Mr. S. M. Mahbubur Rahman, Division Head, IWM

Rapporteurs:

Mr. B.M.M. Mazharul Huq, Former Secretary & Consultant, BDPC,

Mr. Saad M. Siddique, PEng, IWM

Mr. Minhajuddin Ahmed, IWM

Mr. Abdul Latif Khan, CDMP

Mr. Nojibur Rahman, CDMP

Working Group 2: Impact of Flood on National Transportation and Mitigation Options

Moderator: Mr. Shafiqul Islam, Secretary, Ministry of Communication

Mr. Qumrul Islam Siddiqui, Executive Director, DTCB

Working Group Coordinator: Mr. Jalauddin Md. Abdul Hye, PEng, DED, IWM

Rapporteurs:

Md. Azizul Haque, BWDB

Mr. Abu Saleh Khan, PEng, IWM

Mr. Dilip Kumar Guha, RHD

Mr. A.T. M. Khaleduzzaman, BWDB

Working Group 3: Impact of Flood on Agriculture, Livestock, Fisheries & Industries Sector and Mitigation Options

Moderator: Dr. M. Asaduzzaman, Research Director, BIDS

Working Group Coordinator: Mr. Ahmadul Hassan, Senior Water Resources Planner, CEGIS

Rapporteurs:

Mr. K.M. Nabiul Islam, BIDS

Ms. Iffat Huque, CEGIS

Ms. Pia Afreena Khaleda Huq, CEGIS

Working Group 4: Impact of Flood on Housing, Urban Planning and Utilities

(Water Supply, Sanitation) & Environment and Mitigation Options

Moderators: Professor Nazrul Islam, Department of Geography & Environment, Dhaka University

Working Group Coordinator: Dr. Kazi Ali Azam, Deputy Managing Director, DhakaWASA

Rapporteurs:

Mr. Sirajuddin, Dhaka WASA Mr. Mir Mustafa Kamal, IWM Mr. Mir Abdul Matin, CEGIS

Working Group 5: Impact of Flood on Social Services and Law & Order and Mitigation Options

Moderator: Prof. A.Z.M Zahid Hossain, Professor, Dhaka Medical Collage & Secretary General, Bangladesh Medical Association

Working Group Coordinator: Mr. Bosiruddin Ahmed, LGED

Rapporteurs:

Dr. Ahsan Uddin Ahmed, BUP Mr. Abdul Hai, BWDB S.H.M. Fakhruddin, CEGIS Dr. Syed Akram Hossain, BSMMU Dr. Baqui Billah, NIPSOM

Working Group 6: Impact of Flood on Economy, Major Infrastructures & Livelihood and Mitigation Options

Moderator: Professor Mahbubullah, Chairman, Sonali Bank & Economics Department, Chittagong University

Working Group Coordinator: Mr. Iftekher Ahmed, LGED

Rapporteurs:

Mr. A. N. M. Obaidullah, BPDB Mr. Masumur Rahman Khalilli, Journalist Dr. Shantana Rani Halder, CDMP

List of Participants

Dignitaries

1. Mr. Tareque Rahman

ERD

- 2. Mirza Tasadduk Hossain Baig, Secretary, Economic Relations Division
- 3. Mr. M. A Muktadir Mazumder, Joint-Chief, Economic Relations Division

Finance Division

- 4. Mr. Zakir Ahmed Khan, Secretary, Finance Division
- 5. Mr. Mohammad Abdul Majid, Joint-Secretary, Finance Division

Planning Commission

- 6. Mr. Fazlur Rahman, Secretary, Planning Commission
- 7. Mr. Badiur Rahman, Member, Planning Commission
- 8. Mr. S. Y Khan Majlish, Member, Planning Commission
- 9. Mr. Abul Khair, Division Chief, Planning Commission
- 10. Mr. S. M. Shamsul Alam, Member, Planning Commission
- 11. Mr. Md. Mosarraf Hossain Khan, Joint-Chief, Planning Commission
- 12. Mr. S. A. S. M. Taifur, Division Chief, Planning Commission
- 13. Mr. Md. Rezaul Karim, Deputy-Chief, Planning Commission
- 14. Mr. Md. Badrul Arefin, Sr. Astt. Secretary, Planning Commission.
- 15. Dr. Quazi Mesbahuddin Ahmed, Member, Planning Commission
- 16. Dr. Bazlul Haque Khandker, Consultant, Planning Commission

IMED

- 17. Mr. Subash Chandra Ghosh, Division Chief, IMED,
- 18. Dr. Md. Idris Ali Dewan, Director General, IMED
- 19. Ms. Roksana Begum, Director General, IMED
- 20. Mr. Mohammad Mesbahuddin, Director General, IMED

Ministry of Agriculture

- 21. Mr. A. S. M. Abdul Halim, Secretary, Ministry of Agriculture
- 22. Mr. Mohammad Habibur Rahman, Joint-Chief, Ministry of Agriculture
- 23. Dr. M. Nurul Alam, Executive Chairman, BARC
- 24. Mr. Anwar Iqbal, Director, BARC
- 25. Mr. M. A. Mannan Mia, Director General, DAE.
- 26. Mr. Md. Ibrahim Khalil, Director, DAE
- 27. Mr. Wasiuzzaman Akand, Director, DAE

Ministry of Food and Disaster Management.

- Mr. Siddiqur Rahman Chowdhury, Secretary (In-charge), Ministry of Food and Disaster Management.
- 29. Mr. Md. Abu Haider Sarder, Addl. Secretary, Ministry of Food and Disaster Management.
- 30. Mr. Md. Wazed Ali Khan, Joint Secretary, Ministry of Food and Disaster Management.
- 31. Ms. Hosne Ara Begum, Deputy Secretary, Ministry of Food and Disaster Management.

- 32. Ms. Shaoli Suman, Sr. Assistant Secretary, Ministry of Food and Disaster Management.
- 33. Ms. Parveen Banu, Sr. Assistant Secretary, Ministry of Food and Disaster Management.
- 34. Mr. Md. Mahfuzur Rahman, Director General, DRR
- 35. Dr. Md. Shahadat Hossain Mahmood, Deputy Director, DRR
- 36. Mr. A. H. M. Shamsul Islam, Director General, DMB
- 37. Syed Ashraf-ul-Islam, Communication Media Specialist, DMB.
- 38. Mr. Muhammad Fazlur Rahman, Director General, Department of Food
- 39. Mr. Elahi Dad Khan, Addl. Director, Department of Food
- 40. Mr. Abdur Rouf, Director, Department of Food
- 41. ·Mr. Nojibur Rahman, CDMP
- 42. ·Mr. Abdul Latif Khan, CDMP
- 43. SM Alamgir, CDMP
- 44. Dr. Shantana Rani Halder, CDMP

Ministry of Post and Tele-communication

- 45. Mr. Mahmud Hasan Mansur, Secretary (In-charge), Ministry of Post and Tele-communication
- 46. Mr. Md. Nurul Islam, Chairman, BTTB
- 47. Mr. Md. Monwar Hossain, Project Director, BTTB

Ministry of Environment and Forest

- 48. Dr. Shoeb Ahmed, Secretary, Ministry of Environment and Forest
- 49. Dr. Mahfuzul Haque, Joint Secretary, Ministry of Environment and Forest
- 50. Mr. Khan M. Ibrahim Hossain, Director General, DoE
- 51. Dr. Mostafa Kamal Faruque, Deputy Director, DoE
- 52. Mr. M. Anwarul Islam, Chief Conservator of Forest, DoF
- 53. Mr. Ruhul Mohaimen Chowdhury, Ast. Chief Conservator of Forest, DoF

Ministry of Defence

- 54. Maj. Gen. A I M Mustafa Reza Noor, ndc, Principal Staff Officer, AFD
- 55. Brig., Gen. Ismat Ahmed Chowdhury, BP, ldmc, psc, Joint Secretary, Ministry of Defence
- 56. Begum Mahbuba Panna, Sr. Astt. Secretary, Ministry of Defence
- 57. Mr. Md. Akram Hossain, Director, Bangladesh Meteorological Department
- 58. Begum Ariumand Habib, Deputy Director, Bangladesh Meteorological Department
- 59. Mr. Abdul Halim Hawlader, Chairman (In-charge), SPARRSO
- 60. Mr. A. Z. M. Zahidul Islam, Sr. Scientific Officer, SPARRSO

Ministry of Housing and Public Works

- 61. Mr. Rafigul Islam Sarker, Director, HBRI
- 62. Mr. Md. Abdus Salam, Research Engineer, HBRI
- 63. Mr. A. T. M. Ataur Rahman, Chairman, National Housing Authority
- 64. Gazi Naismur Reza, Executive Engineer, National Housing Authority

Ministry of Commerce

- 65. Mr. Md. Aminur Rahman, Secretary, Ministry of Commerce
- 66. Mr. Mir Shahabuddin Mohammad, Vice Chairman, Bangladesh Export Promotion Bureau

Ministry of Power, Energy and Mineral Resources Division

- 67. Mr. Ehsan Shamim, ndc, Secretary (In-charge), Power Division.
- 68. Mr. K. H. Masud Siddiqi, Deputy Secretary, Power Division
- 69. Mr. Mokhlesur Rahman Khondaker, Chairman, BPDB

- 70. Mr. M. A. Muttalib, Member, BPDB
- 71. Mr. A.N.M Obaidullah, Sub-Divisional Engineer, BPDB
- 72. Mr. Ziaul Islam Chowdhury, Chairman, REB
- 73. Syed Sarwar Hossain, Executive Director, REB
- 74. Mr. Nazrul Islam, Secretary (In-charge), Energy and Mineral Resources Division
- 75. Mr. A. K. M. Zafor Ullah Khan, Chairman, BPC
- 76. Mr. S. R. Osmani, Chairman, Petrobangla
- 77. Mr. Jalal Ahmed, Joint Secretary, Energy and Mineral Resources Division

Ministry of Civil Aviation and Tourism

- 78. Mr. Akhter Hossain Khan, Secretary (In-charge), Ministry of Civil Aviation and Tourism
- 79. Air Commodore Zahed Quddus, ndu, acsc, Chairman, Civil Aviation Authority
- 80. Mr. Md. Shahab Ullah, Joint Secretary, Ministry of Civil Aviation and Tourism
- 81. Group Capt. M. Obaidur Rahman, psc, Member, Civil Aviation Authority

Ministry of Fisheries and Livestock

- 82. Mr. Iqbal Uddin Ahmed Chowdhury, Secretary (In-charge), Ministry of Fisheries and Livestock
- 83. Mr. Nasimul Gani, Joint Secretary, Ministry of Fisheries and Livestock
- 84. Mr. Md. Nasir Uddin Ahmed, Director General, Department of Fisheries
- 85. Dr. Md. Gias Uddin Khan, District Fisheries Officer, Dhaka.
- 86. Dr. Saleh Uddin Mahmud, Director General, Department of Livestock
- 87. Dr. Abul Kalam Azad, Astt. Director, Department of Livestock
- 88. Dr. M. G. Hossain, Director, Bangladesh Fisheries Research Institute
- 89. Dr. Kazi Md. Imdadul Haque, Director General, Bangladesh Livestock Research Institute.

Ministry of Communication

- 90. Mr. Md. Shafiqul Islam, Secretary, Ministry of Communication
- 91. Mr. Md. Abdul Ohab, Additional Secretary, Ministry of Communication
- 92. Mr. Quamrul Islam Siddique, Executive Director, DTCB.
- 93. Mr. Md. Akhter Hossain, Director, DTCB
- 94. Mr. A.T.M. Helal Uddin Nagari, DTCB
- 95. Mr. Ashraful Alam Sarker, DTCB
- 96. Ms. Shamim Khan, DTCB.
- 97. Mr. SK. Rabiul Islam, Chief Engineer, RHD
- 98. Mr. AKM Faizur Rahman, Additional Chief Engineer, RHD
- 99. Mr. Md. Rafigul Islam, Additional Project Director, SRNDP, RHD
- 100.Mr. Dilip Kumar Guha, Project Manager (XEN), SRNDP, RHD
- 101.Mr. Md. Golam Mawla, Technical Officer, DDC.
- Mr. A.F.M. Mustafizur Rahman, Director General, Bangladesh Railway
- 102.Mr. Mohammad Abdullah, Additional Director General, Bangladesh Railway
- 103.Mr. Yusuf Ali Mridha, Director, Bangladesh Railway
- 104. Syed Kamrul Hassan, Director, Bangladesh Railway
- 105.Ms. Shirina Delhoor, Deputy Director, Bangladesh Railway
- 106.Mr. Mohammad Habibur Rahman Masum, Deputy Director, Bangladesh Railway

PRIME MINISTER'S OFFICE

107.Mr. Khandker Md. Shahidul Islam, Secretary, Prime Minister's Office

BEPZA

108.Brig. Gen. Md. Jakir Hossain, psc (retd.), Executive Chairman, BEPZA 109.Mr. Abu Reza Khan, Member, BEPZA

Ministry of Primary and Mass Education

- 110.Mr. Md. Rafiqul Islam, Secretary (In-charge), PMED
- 111.Mr. Md. Abdul Matin Chowdhury. Joint Secretary, PMED
- 112.Mr. ABM Abdus Sattar, Director General, DPE
- 113.Dr. M. Aslam Alam, Project Director, IDEAL Project, DPE

NGO Affairs Bureau

- 114.Mr. Md. Mizanur Rahman, Director General, NGO Affairs Bureau
- 115.Mr. Md. Rafigul Islam, Director, NGO Affairs Bureau

Board of Investment

- 116.Mr. Md. Mahmudur Rahman, Executive Chairman, BOI
- 117.Mr. Md. Nazrul Islam, ndc, Member, Executive Council, BOI

Ministry of Education

- 118.Mr. Faruque Ahmed Siddiqui, Secretary, Ministry of Education
- 119.Mr. Md. Golam Ali Mollah, Joint Chief, Ministry of Education
- 120.Prof. Mohammad Junaid, Director General, DSHE
- 121.Dr. Akhtery Khanam, Director, DSHE
- 122. Prof. Md. Abul Bashar, Director General, DTE
- 123.Dr. Md. Fazlul Karim, Director, DTE
- 124.Mr. Zahidur Rahman, Chief Engineer, EED
- 125.Mr. Ahad Ali, Executive Engineer, EED

Ministry of Water Resources

- 126.Dr. Md. Omar Faruque Khan, Secretary, Ministry of Water Resources
- 127.Mr. Habib Ullah Mazumder, Joint Secretary, Ministry of Water Resources
- 128.Mr. Md. Mokhlesuzzaman, Director General, BWDB
- 129.Mr. Gias Uddin Ahmed Chowdhury, Additional Director General, BWDB
- 130.Mr. Md. Saidur Rahman, Chief Engineer, BWDB
- 131.Mr. Sharif Rafiqul Islam, Chief (Planning), BWDB
- 132.Mr. Amir Khasru, Chief (Monitoring), BWDB
- 133.Mr. Selim Bhuiyan, Executive Engineer, FFWC, BWDB
- 134.Mr. Mozaddad Al Faruque, Director General, WARPO
- 135.Mr. M. Ali Akbar Haider, River Research Institute
- 136.Mr. Touhidul Anwar Khan, Member, Joint River Commission.
- 137.Mr. Emad Uddin Ahmed, Executive Director, IWM.
- 138.Mr. Jalal Uddin Md. Abdul Hye, Divisional Chief, IWM
- 139.Dr. Riaz Khan, Executive Director, CEGIS
- 140.Mr. Mujibul Huq, Director, CEGIS
- 141.Mr. Sultan Ahmed, Program Manager, CEGIS
- 142.Mr. Hasan Ali, GIS Expert, CEGIS
- 143.Mr. Mominul Haque Sarker, Morphologist, CEGIS
- 144.Mr. S.M. Mahbubur Rahman, Head, Water Resources Division, IWM
- 145.Mr. Abu Saleh Khan, Head Flood Management Division, IWM
- 146.Mr. Saad M. Siddique, Water Resources Expert, IWM
- 147.Mr. Minhajuddin Ahmed, Water Resources Expert, IWM
- 148.Mr.Ahmadul Hassan, Senior Expert, CEGIS

- 149.Mr. S.H.M.Fakhruddin, Water Resources Engineer, CEGIS
- 150.Mr. Mir Abdul Matin, GIS Programme Manager, CEGIS
- 151.Ms. Iffat Hugue, RS Expert, CEGIS
- 152.Ms. Pia Afreena Khaleda Huq, GIS Expert, CEGIS

Ministry of Home Affairs

- 153.Mr. Muhammad Omar Faruque, Secretary, Ministry of Home Affairs
- 154.Mr. Shahudul Haque, Inspector General of Police.
- 155. Maj. Gen. Manjurul Alam, ndc, psc, Director General, Ansar and VDP
- 156.Maj. Gen. Md. Jahangir Alam, ndc, psc, Director General, Bangladesh Rifles
- 157.Mr. S. M. Zahurul Islam, Additional Secretary, Ministry of Home Affairs.
- 158.Col. Faruque Ahmed, Director, Ansar and VDP
- 159.Col. Abul Kalam Mohammad Humayun Kabir, psc, Director, Bangladesh Rifles.
- 160.Mr. Md. Lutfor Rahman, Deputy Inspector General of Police

Ministry of Health and Family Welfare

- 161.Mr. A. F. M. Sarwar Kamal, Secretary, Ministry of Health and Family Welfare
- 162.Dr. AKM Helaluzzaman, Joint Secretary, Ministry of Health and Family Welfare
- 163. Professor Dr. Mizanur Rahman, Director General, Department of Health
- 164. Prof. M. A. Hadi, Vice Chancellor, BSMMU
- 165.Mr. Md. Fazlur Rahman, Director General, Department of Family Planning
- 166. Professor, Dr. Abul Kalam Azad, Director, IEDCR, Department of Health
- 167.Dr. Syeda Badrun Nahar, Director, Department of Health
- 168.Dr. Roushan Ara, Assistant Director, Department of Health

Ministry of LGRD&C

- 169.Mr. A. H. M. Abul Quasem, Secretary (In-charge), Local Government Division.
- 170.Mr. Sharful Alam, Director General (MEE), Local Govt. Division
- 171.Mr. Azizur Rahman, Director General, NILG
- 172.Mr. Md. Shahidul Hassan, Chief Engineer, LGED
- 173.Mr. Nurul Islam, Superintending Engineer, LGED
- 174.Mr. Md. Wahidur Rahman, Superintending Engineer, LGED
- 175.Mr. Iftekhar Ahmed, Deputy Project Director, LGED
- 176.Mr. A.N.H Akhter Hossain, P.Eng., Managing Director, DWASA
- 177.Dr. Kazi Ali Azam, Deputy Managing Director, DWASA
- 178.Mr. Md. Khorsed Alam, Chief Engineer, DPHE
- 179.Mr. Amanullah Al Mahmud, Superintending Engineer, DPHE
- 180.Mr. Mohammad Abul Kashem, CEO, Sylhet City Corporation
- 181. Alhaj G. K. Gaus, Chairman, Hobiganj Pourashava
- 182.Mr. Shafiqur Rahman Bhuiyan, Chairman, Chandpur Pourashava
- 183.Mr. Faijul Karim Mayun, Chairman, Moulvibazar Pourashava
- 184. Dewan Md. Naziuddin, Chairman, Dhamrai Pourashava
- 185.Mr. Mohd. Shamim Al Raji, Chairman, Singra Pourashava
- 186.Mr. Ahsanul Taiyab Jakir, Administrator, Sonatala Pourashava,
- 187.Mr. Md. Umar Ali, Chairman, Halogram Union, Kurigram.
- 189.Mr. Md. Abdur Jabbar, Chairman. Garadaha Union, Sirajganj
- 190.Dr. Alhaj AKM Mahbubur, Chairman, Digpait Union, Jamalpur

188.Mr. Roushan Khan Sagor, Chairman, Dargapasha Union, Sunamganj.

- 191.Mr. Zahiruddin Talukder, Chairman, Rudrakar Union, Shariatpur
- 192.Mr. Misbahul Kadir Fahim, Chairman, Laksmipasha Union, Sylhet
- 193.Mr. Md. Habibur Rahman, CEO, Dhaka City Corporation
- 194.Mr. Md. Abul Hasnat, Executive Engineer, Dhaka City Corporation

- 195.Mr. Md. Mahbub Ahmed, Zonal Executive Officer, Dhaka City Corporation
- 196.Mr. Md. Hedayetul Islam Chowdhury, Secretary (In-charge), Rural Development and Cooperatives Division
- 197.Kh. Mizanur Rahman, Registrar, Department of Cooperatives
- 198.Mr. AF.M. Matiur Rahman, Director General, BRDB
- 199.Mr. Saifuddin, Sr. Asstt. Secretary, Rural Development and Cooperatives Division.

Ministry of Information

- 200.Mr. A.M.M. Nasir Uddin, Secretary (In-charge) Ministry of Information
- 201. Khondaker Abdus Sami, Joint Secretary, Ministry of Information
- 202.Mr. Zafor Ahmed Chowdhury, Director General, BTV.
- 203.Director General, Bangladesh Betar
- 204.Mr. Gaziul Hasan Khan, Managing Director and Chief Editor, BSS

Ministry of Foreign Affairs

- 205.Mr. Shamsher M Chowdhury, BB, Foreign Secretary, Ministry of Foreign Affairs
- 206.Ms. Ismat Jahan, Director General, Ministry of Foreign Affairs.
- 207.Mr. Zahirul Haque, Director General, Ministry of Foreign Affairs

Ministry of Women and Children Affairs

208.Dr. Yamin Akbari, Project Director, Ministry of Women and Children Affairs

Cabinet Division

- 209. Commissioner, Dhaka Division
- 210. Commissioner, Sylhet Division
- 211. Deputy Commissioner, Dhaka.
- 212. Deputy Commissioner, Sunamganj.
- 213. Deputy Commissioner, Chandpur.
- 214. Deputy Commissioner, B. Baria.
- 215. Deputy Commissioner, Hobiganj.
- 216.Deputy Commissioner, Netrakona.
- 217. Deputy Commissioner, Narayanganj.
- 218. Upazila Nirbahi Officer, Nagarpur, Tangail
- 219. Upazila Nirbahi Officer, Tarail, Kishoreganj
- 220. Upazila Nirbahi Officer, Sadar, Narsingdi
- 221. Upazila Nirbahi Officer, Jamalganj, Sunamganj
- 222. Upazila Nirbahi Officer, Ajmiriganj, Hobiganj
- 223. Upazila Nirbahi Officer, Rupganj, Narayanganj
- 224. Upazila Nirbahi Officer, Kajipur, Sirajganj
- 225. Upazila Nirbahi Officer, Fulchhari, Gaibandha

Ministry of Establishment

- 226.Mr. Safar Raj Hossain, Secretary (In-charge), Ministry of Establishment
- 227.Mr. Md. Abdur Rob Hawlader, Joint Secretary, Ministry of Establishment

Non-Government Organizations

- 228.Mr. Md. Akhter Hossain, Deputy General Manager, Grameen Bank
- 229.Mr. T. M. Abdus Salam, Sr. Principal Officer, Grameen Bank
- 230.Dr. Fahmida Khatun, Research Fellow, CPD
- 231.Dr. Ananya Raihan, Research Fellow, CPD

- 232.Dr. Uttam Kumar Deb, Research Fellow, CPD
- 233.Mr. Farhad Mazhar, Managing Director, UBINIG
- 234.Ms. Farida Akhter, Executive Director, UBINIG
- 235. Professor Mahmudur Rahman, Coordinator, Dhaka Community Hospital
- 236.Mr. Md. Javed Yusuf, Director, Dhaka Community Hospital
- 237.Ms. Hasna Moudud, Chairperson, CWEE
- 238.Mr. Zakir Hossain, Director, Water Aid
- 239.Mr. Monzu Morshed, Coordinator, DMP, CARE-Bangladesh
- 240.Mr. Rashiduzzaman Ahmed, IUCN-Bangladesh
- 241.Mr. BMM Mozaharul Haque, Consultant, BDPC
- 242.Ms. Farida Shahnaz, IUCN-Bangladesh
- 243.Mr. Farid Hassan Ahmed, Oxfam GB
- 244. Kazi Rafigul Alam, Executive Director, Dhaka Ahsania Mission
- 245.Mr. Saidur Rahman, Executive Director, BDPC
- 246.Mr. Moloy Chaki, Programme Coordinator, BDPC
- 247.Dr. M. Anwarul Azim, President, The Institution of Engineers, Bangladesh
- 248.Dr. M. A. Hadi, President, Bangladesh Medical Association.
- 249.Kbd. Rafiq Ahmed, President, Krishibid Institution.
- 250.Mr. Eyakub Hossain Sikder, Institute of Diploma Engineers, Bangladesh.
- 251.Mr. A.K.M.A. Hamid, General Secretary, Institute of Diploma Engineers, Bangladesh.

Professional Bodies

- 252. Colonel M M Jahangir psc (retd.), Secretary General, FBCCI
- 253.Mr. Mizanur Rahman Mukul, Deputy Secretary, FBCCI
- 254.Mr. Shamimur Rahman, Assistant Secretary, FBCCI

Media

- 255.Mr. Rahat Khan, Daily Ittefaq
- 256.Mr. Shafiq Rehman, Jaijaidin
- 257.Mr. Mahfuz Anam, Daily Star
- 258.Mr. Md. Bahauddin, Daily Ingilab
- 259. Barrister Moinul Hossain, Daily Ittefag
- 260.Mr. Golam Sarwar, Daily Jugantor
- 261.Mr. Matiur Rahman Chowdhury, Manbjamin
- 262.Mr. Sadek Khan, Holiday
- 263.Mr. Enayetullah Khan, UNB
- 264.Mr. Matiur Rahman, Daily Prathom Alo
- 265.Mr. Elahi Newaj Khan. President, DUJ
- 266.Mr. Riaz Uddin Ahmed, President, National Press Club
- 267.Mr. Shawkat Mahmud, General Secretary, National Press Club
- 268.Mr. Kazi Siraj, Daily Dinkal

University/Research Institutions

- 269. Prof. Dr. Ahmed Kamal, Dhaka University
- 270.Prof. Dr. Wahiduddin Mahmood, Dhaka University
- 271.Dr. AKM Zahir Uddin Chowdhury, IWFM, BUET
- 272. Prof. Dr. AMM Shafiullah, BUET
- 273. Prof. Dr. Feroze Ahmed, BUET
- 274. Prof. Dr. M. Mujibar Rahman, BUET
- 275.Dr. M. Asaduzzaman, Director General, BIDS
- 276.Dr. Kazi Shahabuddin, Research Fellow, BIDS

- 277.Dr. K. M. Nabiul Islam, Research Fellow, BIDS
- 278.Mr. M. A. Rahim, Associate Professor, BUET
- 279. Prof. Dr. Sk. Sekendar Ali, BUET
- 280. Prof. Dr. Md. Fazlul Bari, BUET
- 281.Mr. Mohammad Abdullah, Editor, SAARC Agriculture Information Centre
- 282.Ms. Eva Benita A Tuzon, Programme Officer, CIRDAP

Bangladesh Red Crescent Society

- 283.Maj. Gen. Z. A. Khan (Retd.), Chairman, BRCS
- 284.Mr. Anthony Ronald Tony Marion, Head of Delegation, IFRC, BRCS

Development Partners

- 285.Mr. Kees Beemsterboer, Ambassador, The Royal Netherlands Embassy
- 286.Dr. Armand Evers, First Secretary, Water Sector, The Royal Netherlands Embassy
- 287.Mr. Zahir Uddin Ahmad, Adviser, Water Sector, The Royal Netherlands Embassy
- 288.Mr. Zafar Iqbal, Sr. Programme Officer, JBIC
- 289.Dr. Michael Nienhaus, Country Director, GTZ
- 290.Mr. Akio Arai, Resident Representative, JICA
- 291.Mr. Takuya Sugawara, Deputy Resident Representative, JICA
- 292.Ms. Dilruba Haier, Assistant Resident Representative, UNDP
- 293.Mr. Tarik-ul-Islam, Sr. Programme Officer, UNDP
- 294.Mr. Paul Edwards, Chief (Water and Env. Sanitation) UNICEF
- 295.Mr. A.K. Masood Ahmed, Project Officer, UNICEF
- 296.Ms. Annemieke de los Santos, Representative, UNFPA
- 297.3 representatives from World Bank
- 298.2 representatives from ADB

Others

- 299.Mrs. Hasna J. Moudud, Chairperson, CWEE
- 300. Syed Rezwana Chowdhury, BELA
- 301.Mr. Kamrul Islam, BEJF
- 302.Mr. Hasan Khaled, Assistant General Manager, PKSF
- 303.Mr. Abu Taher Khan, General Manager, SDF
- 304.Mr. Nazrul Islam, CEO, IIFC
- 305.Mr. Md. Yunus Miah, President, Bangladesh Dairy Farm Owners Association
- 306.Mr. Afzal H. Khan, Advisor, Bangladesh Dairy Farm Owners Association
- 307.Mr. Mafizul Islam, Organizing Secretary, Bangladesh Dairy Farm Owners Association
- 308.Mr. Jayanta Kumar Basu, Programme Officer, Bangladesh Freedom Foundation
- 309. Prof. Mahbub Ullah, Chairman, Sonali Bank & Prof. Department of Economics, Chittagong University.