
MAP 1: ORTHORECTIFIED AERIAL PHOTO FOR PART OF KIRTIPUR MUNICIPALITY

Acquisition Date:18 March 1992



200

200 100 0


400

600 Metres

Projection: Modified UTM Sphernid: Evennet 1880 Origin: 87 00 00 E, 00 00 00 N False Coordinates of Origin: 590,000m E, 0m N Scale Factor at Central Meridian: 0.9999

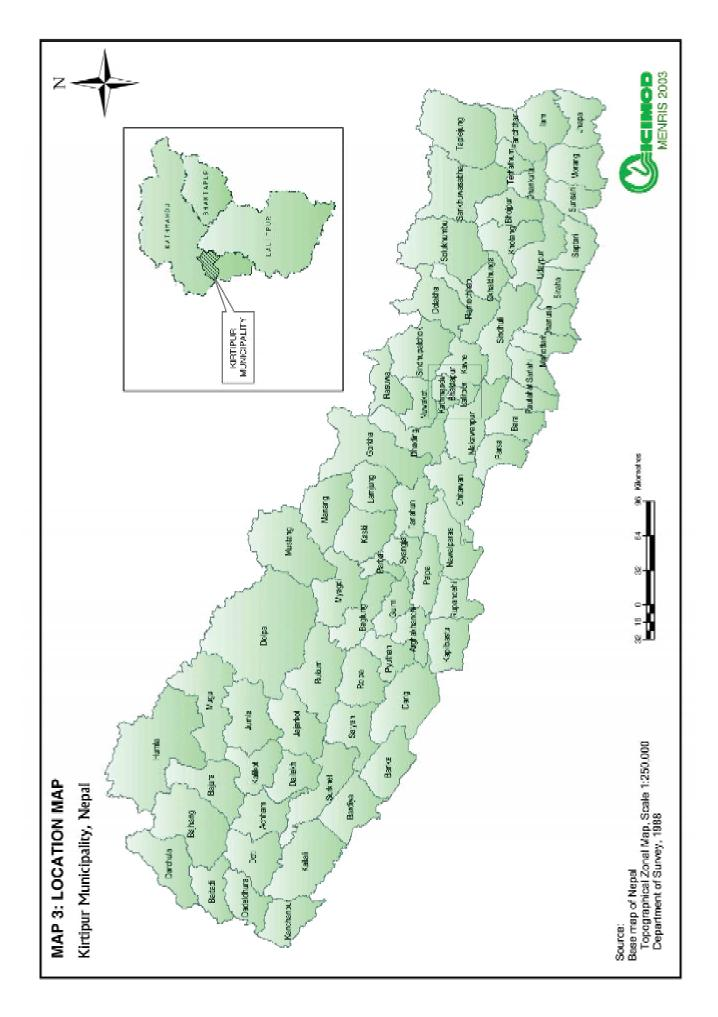
ICIMOD MENRIS 2003 MAP 2: IKONOS SATELLITE IMAGE FOR PART OF KIRTIPUR MUNICIPALITY

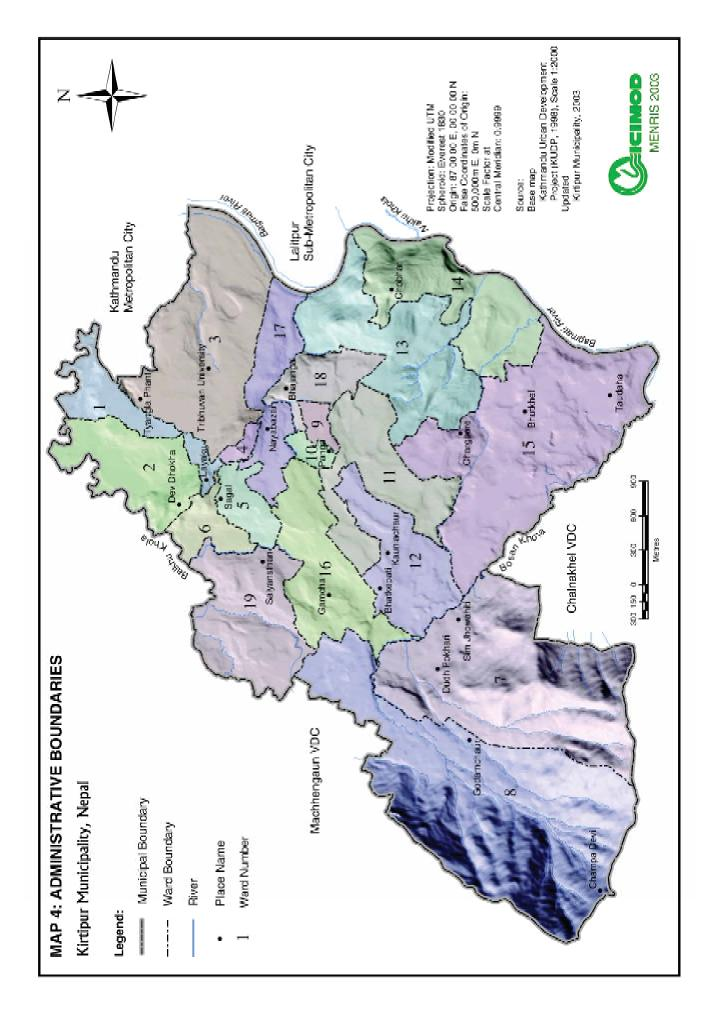
Acquisition Date:10 November 2001

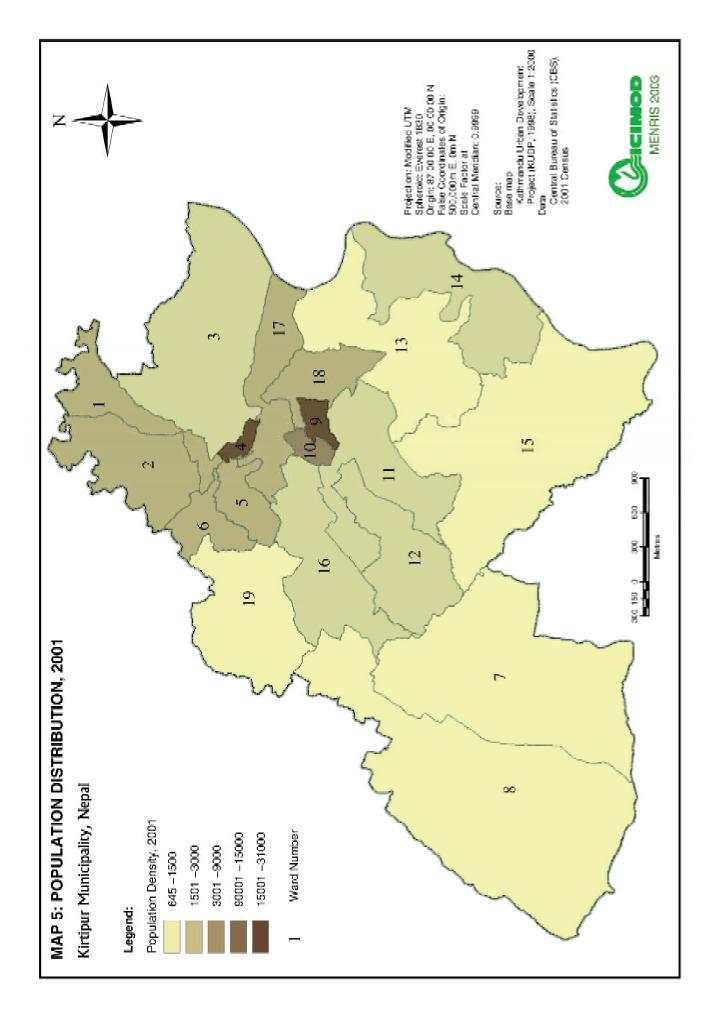


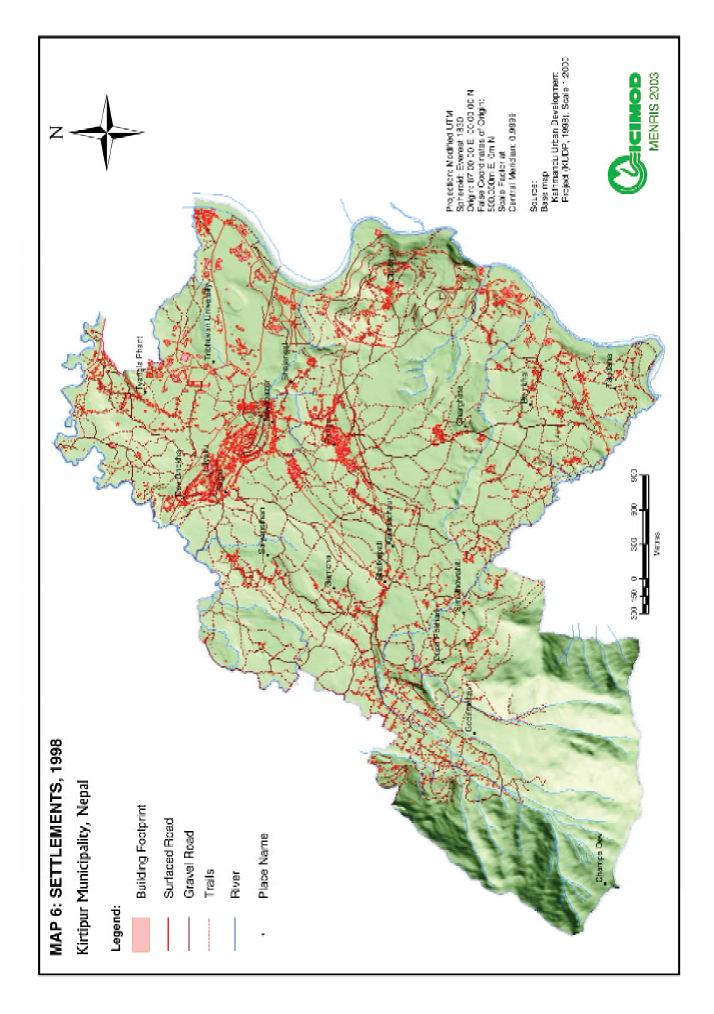
Projection: Modified UTM Spheroid: Everest 1830 Origin: 87.00.00 E, 00.00.00 N False Coordinates of Origin: 500,000m E, 0m N Scale Factor at Control Meridian: 0.9999

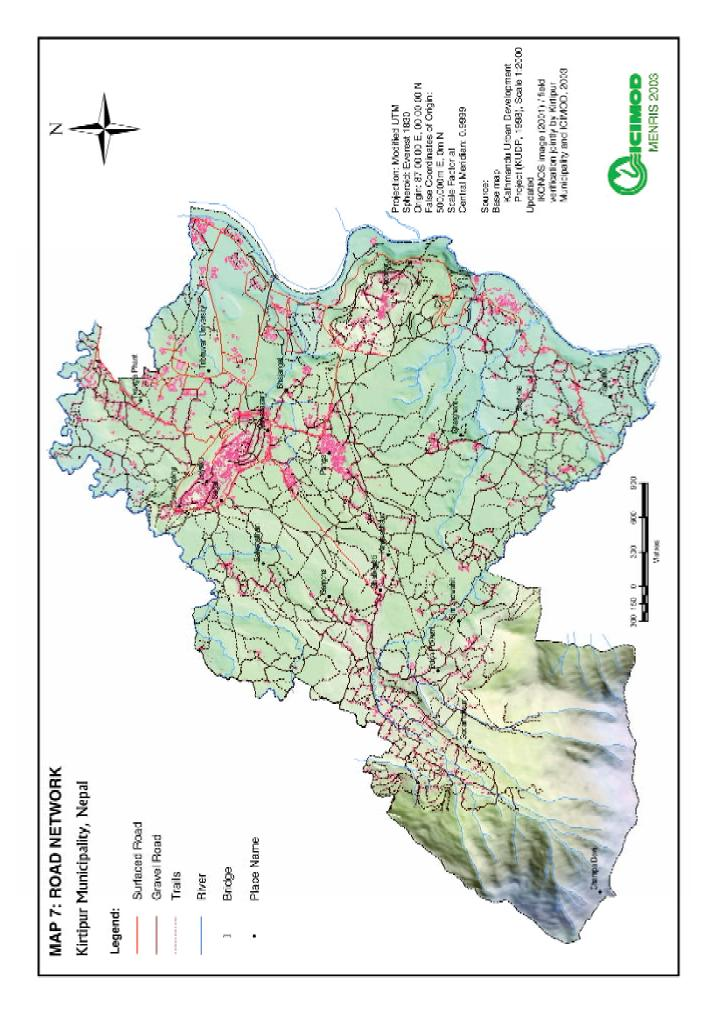
MENRIS 2003

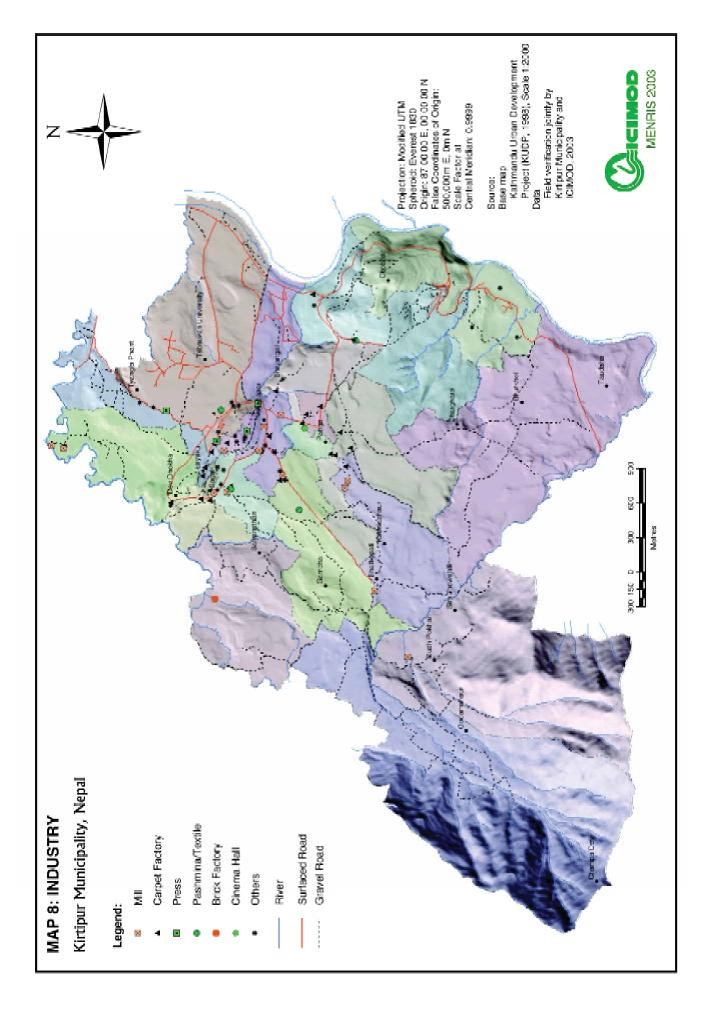


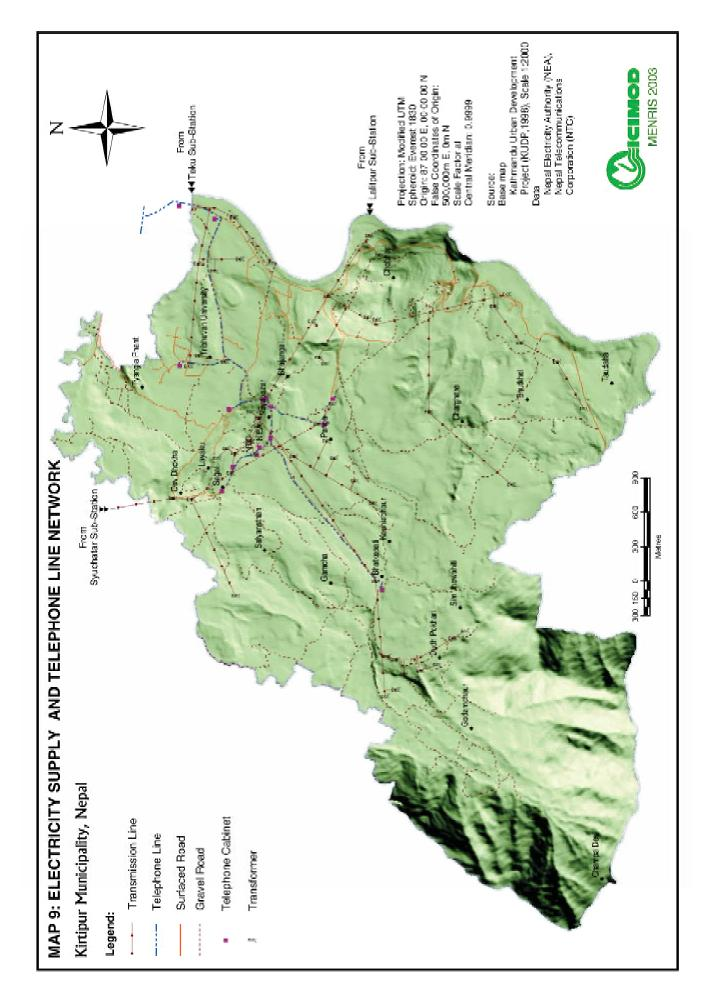












Maps

